

Policy & Research Division, Derbyshire County Council

Pilsley

Area Type and Code Parish (E04002800)

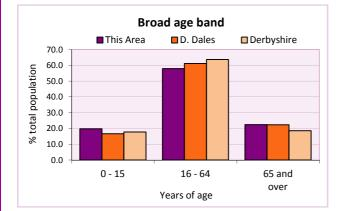
Age structure

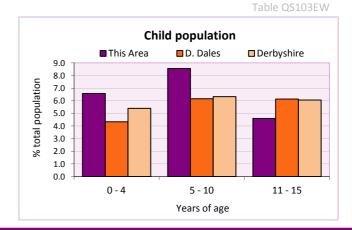
Total population	l .	Total 16+	population		
152		1	22		
			Table KS1	LO2EW	Average age
Residents by age	Number of	All as %	of total popula	ation	This Area
	people	This Area	D. Dales	Derbyshire	
0 to 4 years	10	6.6	4.3	5.4	40
5 to 7 years	7	4.6	3.0	3.2	
8 to 9 years	4	2.6	2.1	2.1	+
10 to 14 years	7	4.6	5.9	5.8	
15 years old	2	1.3	1.2	1.3	D. Dales
16 to 17 years	3	2.0	2.4	2.6	D. Duics
18 to 19 years	2	1.3	2.0	2.3	
20 to 24 years	9	5.9	4.2	5.3	
25 to 29 years	5	3.3	3.8	5.3	+
30 to 44 years	27	17.8	16.9	19.6	
45 to 59 years	30	19.7	23.2	21.4	Derbyshire
60 to 64 years	12	7.9	8.5	7.1	Derbysnite
65 to 74 years	16	10.5	12.0	10.1	10
75 to 84 years	13	8.6	7.2	6.0	
85 to 89 years	4	2.6	2.0	1.6	4/
90 years and over	1	0.7	1.1	0.8	

Table KS102EW

Stages of life

Population by age band	Number of	% of	total population	
	people	This Area	D. Dales	Derbyshire
Pre-school (0 to 4 years)	10	6.6	4.3	5.4
Primary school (5 to 10 years)	13	8.6	6.2	6.3
Secondary school (11 to 15 years)	7	4.6	6.1	6.1
Working age (16 to 64 years)	88	57.9	61.1	63.7
Pensionable age (65 +)	34	22.4	22.3	18.6





Page

1

Source: Adapted from data supplied by Office for National Statistics licensed under the Open Government Licence v1.0

DERBYSHIRE County Council Improving life for local people

ID

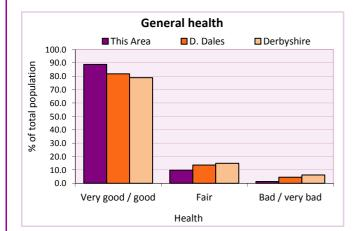
Pilsley

Area Type and Code Parish (E04002800)

Health

General health	Number of people			% of	total populatio	on
	Males	Females	All	This Area	D. Dales	Derbyshire
Very good / good	67	68	135	88.8	81.8	78.9
Fair	8	7	15	9.9	13.7	14.9
Bad / very bad	1	1	2	1.3	4.5	6.2

					Table L	C3206EW
Limiting long-term health problem or	Number of people			% of t	otal in age grou	up
disability	Males	Females	All	This Area	D. Dales	Derbyshire
0 - 15 years	0	0	0	0.0	3.1	3.7
16 - 64 years	2	4	6	6.8	11.8	14.6
65 +	6	6	12	35.3	48.5	56.4
All ages	8	10	18	11.8	18.5	20.4



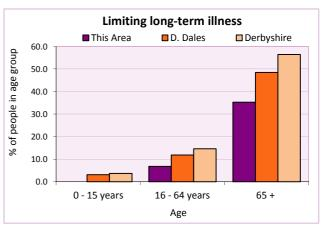


Table LC3206EW

Carers

Provision of unpaid care	Number of people			All as % of total population		
	Males	Females	Total	This Area	D. Dales	Derbyshire
Hours spent caring (per week):						
- 1 to 19 hours	41	52	93	61.2	9.2	7.8
- 20 to 49 hours	0	0	0	0.0	1.2	1.5
- 50+ hours	1	1	2	1.3	2.2	2.7
All carers	7	9	95	62.5	12.6	12.0

Table LC3301EW

Provision of unpaid care by	Hours spent providing unpaid care		All carers	% of to	otal populatio	n	
age	1-19	20-49	50 or more	All callers	This Area	D. Dales	Derbyshire
0 to 24 years	4,395	723	536	5,654	0.7	0.8	0.8
25 to 64 years	45,185	8,150	12,191	65,526	8.5	7.6	7.2
65 years and over	10,265	2,851	8,338	21,454	2.8	2.4	2.2

Table LC3301EW



Source: Adapted from data supplied by Office for National Statistics licensed under the Open Government Licence v1.0 Enquiries: (01629) 538256 or email: research@derbyshire.gov.uk



Pilsley

Area Type and Code Parish (E04002800)

Single person households

Single person households	Number of	% of to	% of total households		
	households	This Area	D. Dales	Derbyshire	
Lone parent households	3	4.5	4.5	6.1	
- of which is in employment	3	4.5	1.8	2.2	
 of which is not in employment 	-	1.5	1.4	1.7	
Lone pensioner households	12	18.2	15.1	13.0	

Table KS107EW

Marital status

Marital status	Number of	% of total adults (16+)			
	people	This Area	D. Dales	Derbyshire	
Single	29	23.8	25.4	29.3	
Married	70	57.4	54.8	50.5	
Same-sex civil partnership	1	0.8	0.3	0.2	
Separated	3	2.5	2.1	2.4	
Divorced	9	7.4	9.0	9.9	
Widowed/ surviving partner	10	8.2	8.4	7.7	

Table KS103EW

Couples	Number of	% of total adu	ults (16+) in house	eholds
	people	This Area	D. Dales	Derbyshire
Living as a couple of which	84	68.9	65.7	63.4
- Married	68	55.7	54.7	50.0
- Cohabiting	14	11.5	10.3	12.8
 Registered same sex civil partnership or cohabiting same sex couple 	2	1.6	0.8	0.7

Table QS108EW

Religion

Religion	Number of	% of t		
	people	This Area	D. Dales	Derbyshire
Christian	108	71.1	68.7	63.6
Buddhist	0	0.0	0.2	0.2
Hindu	0	0.0	0.1	0.2
Jewish	0	0.0	0.1	0.0
Muslim	0	0.0	0.2	0.3
Sikh	0	0.0	0.0	0.3
Other religions	0	0.0	0.3	0.4
No religion	27	17.8	23.2	28.0
Not stated	17	11.2	7.2	7.0

Table KS209EW



Source: Adapted from data supplied by Office for National Statistics licensed under the Open Government Licence v1.0 Page 3

Pilsley

Ethnicity

Area Type and Code Parish (E04002800)

Ethnic group	Num	ber of People		% of t	otal populatio	n
	Male	Female	All	This Area	D. Dales	Derbyshire
White British	71	75	146	96.1	96.8	95.8
Black and Minority Ethnic (BME)	5	1	6	3.9	3.2	4.2
White Other	4	1	5	3.3	1.8	1.7
- Irish	1	-	1	0.7	0.5	0.4
- Gypsy or Irish Traveller	-	-	-	0.0	0.0	0.0
- Other White	3	1	4	2.6	1.3	1.2
Mixed	-	-	-	0.0	0.7	0.9
- White & Black Caribbean	-	-	-	0.0	0.2	0.4
- White & Black African	-	-	-	0.0	0.1	0.1
- White & Asian	-	-	-	0.0	0.2	0.3
- Other Mixed	-	-	-	0.0	0.1	0.2
Asian or Asian British	1	-	1	0.7	0.6	1.1
- Indian	1	-	1	0.7	0.1	0.5
- Pakistani	-	-	-	0.0	0.1	0.1
- Bangladeshi	-	-	-	0.0	0.0	0.0
- Chinese	-	-	-	0.0	0.1	0.2
- Other Asian	-	-	-	0.0	0.2	0.2
Black or Black British	-	-	-	0.0	0.1	0.4
- Black Caribbean	-	-	-	0.0	0.1	0.1
- Black African	-	-	-	0.0	0.0	0.2
- Other Black	-	-	-	0.0	0.0	0.0
Arab	-	-	-	0.0	0.0	0.0
Other ethnic group	-	-	-	0.0	0.1	0.1

Table LC2101EW

Deprivation

Deprivation	Number of	% of total households		
	households	This Area	D. Dales	Derbyshire
Household not deprived in any dimension	35	53.0	48.6	43.5
Household deprived in one dimension	22	33.3	31.7	31.3
Households deprived in two or more dimensions	9	13.6	19.7	25.2

Table QS119EW

Number of cars in household	Number of	% of t		
	households	This Area	D. Dales	Derbyshire
No cars or vans in household	10	15.2	14.8	20.1
1 car or van in household	30	45.5	40.3	42.4
2 cars or vans in household	19	28.8	33.3	28.9
3 cars or vans in household	5	7.6	8.2	6.4
4 or more cars or vans in household	2	3.0	3.5	2.2

Table KS404EW



Source: Adapted from data supplied by Office for National Statistics licensed under the Open Government Licence v1.0

DERBYSHIRE County Council Improving life for local people

Pilsley

Deprivation cont.

Central heating provision in household	Number of	% of households with one usual resident		
	households	This Area	D. Dales	Derbyshire
No central heating	1	1.5	2.4	2.0
Has Central Heating	65	98.5	97.6	98.0
of which				
- Gas	51	77.3	70.0	83.9
 Electric including storage heaters 	5	7.6	5.5	4.2
- Oil	-	0.0	11.2	2.6
- Solid fuel (wood, coal)	3	4.5	2.8	2.5
- Other and two types	6	9.1	8.1	4.8

Table QS415EW

Area Type and Code

Parish (E04002800)

Migration

Country of birth by year of arrival in the UK	Number of	% of total residents		
	people	This Area	D. Dales	Derbyshire
From within the UK total	148	97.4	96.7	96.7
From outside the UK total	4	2.6	3.3	3.3
of which				
- Ireland	1	0.7	0.3	0.3
- Other EU country	0	0.0	0.9	0.9
- European (Non-EU country)	1	0.7	0.5	0.5
- African	0	0.0	0.4	0.5
- Middle East and Asia	0	0.0	0.6	0.8
- Americas and Caribbean	1	0.7	0.4	0.3
- Australasia and Antarctica	1	0.7	0.2	0.1

Table QS119EW

Length of residence in the UK	Number of	% of		
	people	This Area	D. Dales	Derbyshire
Less than 2 years	0	0.0	0.3	0.3
2 years or more but less than 5 years	0	0.0	0.4	0.5
5 years or more but less than 10 years	0	0.0	0.5	0.6
10 years or more	4	2.6	2.1	2.0
Born in the UK	148	97.4	96.7	96.7

Table QS119EW

For an **explanation** of the various terms used in these tables, please see the accompanying **Glossary**.

There is also a **Summary** profile, and there are other extension profiles covering the following topics:-**Population**, **Economic Activity**, **Equalities**, **Health**, **Households and Housing**.

Profiles in Adobe Acrobat (pdf) format can be downloaded from the Derbyshire Observatory web site, which also provides interactive maps and charts - http://observatory.derbyshire.gov.uk

Please note that figures vary across the Census Profiles as different denominators are used. 2011 Census Table referenc numbers are provided beneath each individual table in the Census Profiles should you require further information.



Page



Source: Adapted from data supplied by Office for National Statistics licensed under the Open Government Licence v1.0