

Policy & Research Division, Derbyshire County Council

Ilkeston Central

Area Type and Code Ward (E05003374)

Age structure

Total population	Total 16+ population
4,707	3,936

Table KS102EW Number of Residents by age All as % of total population people This Area Erewash Derbyshire 0 to 4 years 333 7.1 5.8 5.4 5 to 7 years 3.2 3.2 130 2.8 8 to 9 years 55 1.2 2.1 2.1 10 to 14 years 195 4.1 5.5 5.8 15 years old 58 1.2 1.3 1.3 92 16 to 17 years 2.0 2.6 2.6 2.3 2.3 18 to 19 years 118 2.5 20 to 24 years 469 10.0 6.0 5.3 25 to 29 years 354 7.5 5.7 5.3 30 to 44 years 966 20.5 20.4 19.6 45 to 59 years 920 19.5 20.7 21.4 279 5.9 7.1 60 to 64 years 6.4 65 to 74 years 426 9.1 9.5 10.1 75 to 84 years 242 5.1 6.0 6.0

50

20

Average age
This Area
39
Erewash
41
Derbyshire
42

Table KS102EW

1.6

0.8

1.5

0.8

Stages of life

85 to 89 years

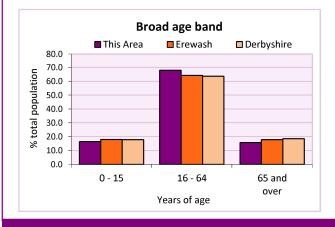
90 years and over

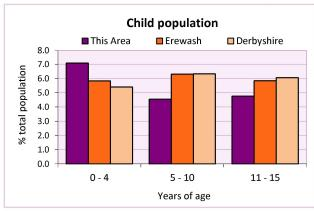
Population by age band	Number of	% of total population		
	people	This Area	Erewash	Derbyshire
Pre-school (0 to 4 years)	333	7.1	5.8	5.4
Primary school (5 to 10 years)	214	4.5	6.3	6.3
Secondary school (11 to 15 years)	224	4.8	5.8	6.1
Working age (16 to 64 years)	3,198	67.9	64.2	63.7
Pensionable age (65 +)	738	15.7	17.8	18.6

1.1

0.4







Ilkeston Central

Area Type and Code Ward (E05003374)

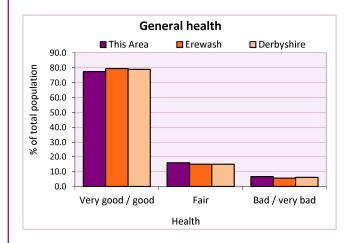
Health

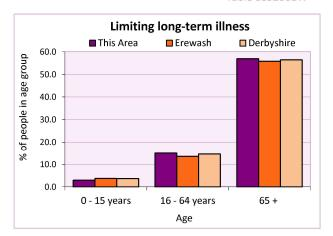
General health	Number of people			% of total population		
	Males	Females	All	This Area	Erewash	Derbyshire
Very good / good	1,867	1,774	3,641	77.4	79.4	78.9
Fair	363	389	752	16.0	15.0	14.9
Bad / very bad	163	151	314	6.7	5.6	6.2

Table LC3206EW

Limiting long-term health problem or	Number of people			% of	up	
disability	Males	Females	All	This Area	Erewash	Derbyshire
0 - 15 years	14	9	23	3.0	3.8	3.7
16 - 64 years	243	238	481	15.0	13.5	14.6
65 +	182	238	420	56.9	55.8	56.4
All ages	439	485	924	19.6	19.3	20.4

Table LC3206EW





Carers

Provision of unpaid care	Number of people			All as % of total population		
	Males	Females	Total	This Area	Erewash	Derbyshire
Hours spent caring (per week):						
- 1 to 19 hours	129	121	250	5.3	7.3	7.8
- 20 to 49 hours	29	37	66	1.4	1.3	1.5
- 50+ hours	43	63	106	2.3	2.6	2.7
All carers	201	221	422	9.0	11.2	12.0

Table LC3301EW

Provision of unpaid care by	Hours spent providing unpaid care		All carers	% of	total populatio	n	
age	1-19	20-49	50 or more	All Caleis	This Area	Erewash	Derbyshire
0 to 24 years	27	6	6	39	0.0	0.0	0.0
25 to 64 years	188	48	63	299	0.0	0.2	0.1
65 years and over	35	12	37	84	0.0	0.1	0.0

Table LC3301EW



Ilkeston Central

Area Type and Code Ward (E05003374)

Single person households

Single person households	Number of	% of to	otal households	
	households	This Area	Erewash	Derbyshire
Lone parent households	159	7.1	7.0	6.1
- of which is in employment	83	3.7	2.4	2.2
- of which is not in employment	76	1.5	2.0	1.7
Lone pensioner households	254	11.4	12.5	13.0

Table KS107EW

Marital status

Marital status	Number of	% of	•)	
	people	This Area	Erewash	Derbyshire
Single	1,518	38.6	31.2	29.3
Married	1,575	40.0	48.4	50.5
Same-sex civil partnership	8	0.2	0.1	0.2
Separated	123	3.1	2.5	2.4
Divorced	453	11.5	10.2	9.9
Widowed/ surviving partner	259	6.6	7.5	7.7

Table KS103EW

Couples	Number of	% of total adults (16+) in households			
	people	This Area	Erewash	Derbyshire	
Living as a couple of which	2,270	57.7	62.3	63.4	
- Married	1,526	38.8	47.9	50.0	
- Cohabiting	712	18.1	13.8	12.8	
 Registered same sex civil partnership or cohabiting same sex couple 	32	0.8	0.6	0.7	

Table QS108EW

Religion

Religion	Number of	% of total population				
	people	This Area	Erewash	Derbyshire		
Christian	2,521	53.6	57.8	63.6		
Buddhist	2	0.0	0.2	0.2		
Hindu	5	0.1	0.4	0.2		
Jewish	2	0.0	0.0	0.0		
Muslim	10	0.2	0.2	0.3		
Sikh	15	0.3	0.3	0.3		
Other religions	13	0.3	0.4	0.4		
No religion	1,805	38.3	33.9	28.0		
Not stated	334	7.1	6.9	7.0		

Table KS209EW



Ilkeston Central

Area Type and Code Ward (E05003374)

Ethnicity

Ethnic group	Num	ber of People		% of total population		
	Male	Female	All	This Area	Erewash	Derbyshire
White British	2,255	2,210	4,465	94.9	95.2	95.8
Black and Minority Ethnic (BME)	138	104	242	5.1	4.8	4.2
White Other	83	59	142	3.0	1.9	1.7
- Irish	15	11	26	0.6	0.5	0.4
- Gypsy or Irish Traveller	-	-	-	0.0	0.0	0.0
- Other White	68	48	116	2.5	1.3	1.2
Mixed	25	18	43	0.9	1.1	0.9
- White & Black Caribbean	13	12	25	0.5	0.7	0.4
- White & Black African	-	-	-	0.0	0.1	0.1
- White & Asian	7	3	10	0.2	0.2	0.3
- Other Mixed	5	3	8	0.2	0.2	0.2
Asian or Asian British	19	16	35	0.7	1.2	1.1
- Indian	13	10	23	0.5	0.7	0.5
- Pakistani	2	1	3	0.1	0.1	0.1
- Bangladeshi	=	=	=	0.0	0.0	0.0
- Chinese	1	-	1	0.0	0.2	0.2
- Other Asian	3	5	8	0.2	0.2	0.2
Black or Black British	6	10	16	0.3	0.5	0.4
- Black Caribbean	2	6	8	0.2	0.3	0.1
- Black African	4	3	7	0.1	0.1	0.2
- Other Black	=	1	1	0.0	0.1	0.0
Arab	_	_	-	0.0	0.0	0.0
Other ethnic group	5	1	6	0.1	0.1	0.1

Table LC2101EW

Deprivation

Deprivation	Number of	% of total households		
	households	This Area	Erewash	Derbyshire
Household not deprived in any dimension Household deprived in one dimension	801 740	35.9 33.2	43.0 31.4	43.5 31.3
Households deprived in two or more dimensions	690	30.9	25.6	25.2

Table QS119EW

Number of cars in household	Number of	% of total households		
	households	This Area	Erewash	Derbyshire
No cars or vans in household	746	33.4	22.4	20.1
1 car or van in household	968	43.4	43.6	42.4
2 cars or vans in household	416	18.6	27.0	28.9
3 cars or vans in household	79	3.5	5.3	6.4
4 or more cars or vans in household	22	1.0	1.7	2.2

Table KS404EW





Ilkeston Central

Area Type and Code Ward (E05003374)

Deprivation cont.

Central heating provision in household	Number of	Number of % of households with one usual resident		
	households	This Area	Erewash	Derbyshire
No central heating	79	3.5	3.2	2.0
Has Central Heating	2,152	96.5	96.8	98.0
of which				
- Gas	1,916	85.9	86.9	83.9
- Electric including storage heaters	119	5.3	4.8	4.2
- Oil	1	0.0	0.4	2.6
- Solid fuel (wood, coal)	18	0.8	0.6	2.5
- Other and two types	98	4.4	4.1	4.8

Table QS415EW

Migration

Country of birth by year of arrival in the UK	Number of	% of total residents		
	people	This Area	Erewash	Derbyshire
From within the UK total	4,514	95.9	96.4	96.7
From outside the UK total	193	4.1	3.6	3.3
of which				
- Ireland	20	0.4	0.4	0.3
- Other EU country	100	2.1	1.0	0.9
- European (Non-EU country)	24	0.5	0.5	0.5
- African	11	0.2	0.4	0.5
- Middle East and Asia	25	0.5	0.8	0.8
- Americas and Caribbean	8	0.2	0.3	0.3
- Australasia and Antarctica	5	0.1	0.1	0.1

Table QS119EW

Length of residence in the UK	Number of	% of total residents		
	people	This Area	Erewash	Derbyshire
Less than 2 years	30	0.6	0.3	0.3
2 years or more but less than 5 years	44	0.9	0.5	0.5
5 years or more but less than 10 years	36	0.8	0.6	0.6
10 years or more	83	1.8	2.3	2.0
Born in the UK	4,514	95.9	96.4	96.7

Table QS119EW

For an **explanation** of the various terms used in these tables, please see the accompanying **Glossary**.

There is also a **Summary** profile, and there are other extension profiles covering the following topics:-**Population**, **Economic Activity**, **Equalities**, **Health**, **Households and Housing**.

Profiles in Adobe Acrobat (pdf) format can be downloaded from the Derbyshire Observatory web site, which also provides interactive maps and charts - http://observatory.derbyshire.gov.uk

Please note that figures vary across the Census Profiles as different denominators are used. 2011 Census Table reference numbers are provided beneath each individual table in the Census Profiles should you require further information.

Version: 3.1



Page 5