

2011 Census: Health Profile

Policy & Research Division, Derbyshire County Council

Smisby

Area type and code Parish (E04002923)

Health

| General health of all people | Nun | nber of people | | All as % of total population | | | |
|------------------------------|-------|----------------|-----|------------------------------|-----------|------------|--|
| | Males | Females | All | This Area | S. Derbys | Derbyshire | |
| Very good / good | 108 | 124 | 232 | 85.9 | 82.0 | 78.9 | |
| Fair | 10 | 17 | 27 | 10.0 | 13.1 | 14.9 | |
| Very bad / bad | 5 | 6 | 11 | 4.1 | 4.9 | 6.2 | |

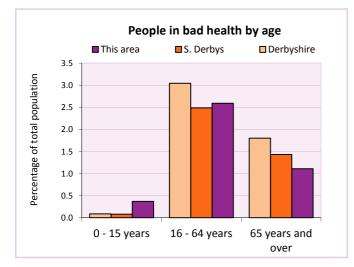
Table LC3206EW

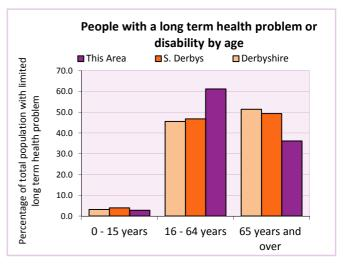
| General health by age and sex | | good / good of total in age | | as % (| Fair health of total in age | e band | Very bad / bad health as % of total in age band | | |
|-------------------------------|-----------|--------------------------------|------------|-----------|---------------------------------|--------|--|-----------|------------|
| | This Area | S. Derbys | Derbyshire | This Area | his Area S. Derbys Derbyshire T | | This Area | S. Derbys | Derbyshire |
| Males | | | | | | | | | |
| 0 to 15 years | 49.1 | 50.7 | 49.8 | 0.0 | 1.0 | 1.1 | 0.0 | 0.2 | 0.3 |
| 16 to 64 years | 38.9 | 42.7 | 41.6 | 3.8 | 5.2 | 5.9 | 1.6 | 1.9 | 2.5 |
| 65 years and over | 28.6 | 23.1 | 21.7 | 10.7 | 16.1 | 16.1 | 7.1 | 6.7 | 7.1 |
| Females | | | | | | | | | |
| 0 to 15 years | 49.1 | 47.1 | 47.8 | 0.0 | 0.7 | 0.8 | 1.8 | 0.2 | 0.2 |
| 16 to 64 years | 47.6 | 42.7 | 41.7 | 5.9 | 5.5 | 6.1 | 2.2 | 1.9 | 2.3 |
| 65 years and over | 28.6 | 24.3 | 24.2 | 21.4 | 21.3 | 21.6 | 3.6 | 8.4 | 9.3 |

Table LC3206EW

| General health by ethnicity | Very good / | Fair | Very bad / | % of ethnic group in bad health | | |
|--------------------------------------|-------------|------|------------|---------------------------------|-----------|------------|
| | good | ran | bad health | This Area | S. Derbys | Derbyshire |
| White British | 222 | 26 | 10 | 3.9 | 5.0 | 6.3 |
| Black and Minority Ethnic population | 10 | 1 | 1 | 8.3 | 3.7 | 4.0 |

Table LC3206EW







Source: Adapted from data supplied by Office for National Statistics licensed under the Open Government Licence v1.0



Enquiries: (01629) 538256 or email: research@derbyshire.gov.uk

2011 Census: Health Profile

Smisby

Area type and code Parish (E04002923)

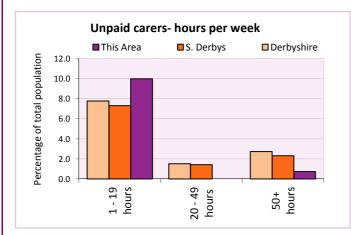
Long-term health problem or disability

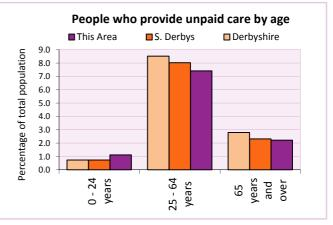
| Long-term health problem or disability | Number of people | | | All as % of total in age band | | | |
|--|------------------|---------|-----|-------------------------------|-----------|------------|--|
| by age | Males | Females | All | This Area | S. Derbys | Derbyshire | |
| 0 to 15 years | 0 | 1 | 1 | 1.8 | 3.5 | 3.7 | |
| 16 to 64 years | 7 | 15 | 22 | 11.9 | 12.6 | 14.6 | |
| 65 years and over | 7 | 6 | 13 | 46.4 | 55.7 | 56.4 | |
| All people | 14 | 22 | 36 | 13.3 | 17.5 | 20.4 | |

Carers

| Provision of unpaid care | Number of people | | | % of total population | | |
|--------------------------------|------------------|---------|-----|-----------------------|-----------|------------|
| | Males | Females | All | This Area | S. Derbys | Derbyshire |
| Hours spent caring (per week): | | | | | | |
| - 1 to 19 hours | 12 | 15 | 27 | 10.0 | 7.3 | 7.8 |
| - 20 to 49 hours | 0 | 0 | 0 | 0.0 | 1.4 | 1.5 |
| - 50+ hours | 0 | 2 | 2 | 0.7 | 2.3 | 2.7 |
| All carers | 12 | 17 | 29 | 10.7 | 11.1 | 12.0 |

| | | | | | | Table | LC3301EW | |
|-----------------------------|-----------------------------------|-------|------------|------------|------------------------------------|-----------|------------|--|
| Provision of unpaid care by | Hours spent providing unpaid care | | | All carers | % of total population in age group | | | |
| age | 1-19 | 20-49 | 50 or more | All carers | This Area | S. Derbys | Derbyshire | |
| - 0 to 24 years | 3 | 0 | 0 | 3 | 1.1 | 0.7 | 0.7 | |
| - 25 to 64 years | 19 | 0 | 1 | 20 | 7.4 | 8.0 | 8.5 | |
| - 65 years and over | 5 | 0 | 1 | 6 | 2.2 | 2.3 | 2.8 | |
| | | | | | | Table | LC3301EW | |





For an explanation of the various terms used in these tables, please see the accompanying Glossary.

There is also a **Summary** profile, and there are other extension profiles covering the following topics:-**Population**, **Economic Activity**, **Equalities**, **Health**, **Households and Housing**.

Profiles in Adobe Acrobat (pdf) format can be downloaded from the Derbyshire Observatory web site, which also provides interactive maps and charts - http://observatory.derbyshire.gov.uk

Please note that figures vary across the Census Profiles as different denominators are used. 2011 Census Table referenc numbers are provided beneath each individual table in the Census Profiles should you require further information.

Version: 3.0



Source: Adapted from data supplied by Office for National Statistics licensed under the Open Government Licence v1.0

DERBYSHIRE County Council

Enquiries: (01629) 538256 or email: research@derbyshire.gov.uk