Policy & Research Division, Derbyshire County Council

# **NHS Erewash**

Area type and code

Clinical Commissioning Group (E38000058)

#### Total households

Total population resident in households	Total number of households	Total number of families in households
93,172	41,013	28,398

A family is defined as a group of people who are either a:

• married, same-sex civil partnership, or cohabiting couple, with or without child(ren)

lone parent with child(ren)

• married, same-sex civil partnership, or cohabiting couple with grandchild(ren) but with no children present from the intervening generation

• single grandparent with grandchild(ren) but no children present from the intervening generation

Average Household Size

East Mids

2.3

Children in couple families need not belong to both members of the couple.

For single or couple grandparents with grandchildren present, the children of the grandparent(s) may also be present if they are not parents or grandparents of the youngest generation present.

#### Household size

Household	size				
	Number of	% of total households			
Persons	households	This Area	East Mids	England	
1	12,184	29.7	29.0	30.2	
2	15,036	36.7	36.2	34.2	
3	6,834	16.7	15.6	15.6	
4 or more	6,959	17.0	19.2	20.0	
,			Table	LC4404EW	

This Area

2.3

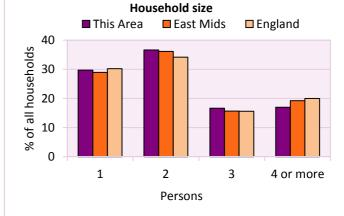


Table KS403EW

England

2.4

#### Household composition

Average household size

Persons

93,172

Number of

households

41,013

Household composition	Number of	%	% of total households	
	households	This Area	East Mids	England
One person households:	12,184	29.7	29.0	30.2
- Pensioner	5,007	12.2	12.3	12.4
- Other	7,177	17.5	16.7	17.9
One family households:	22,390	54.6	54.5	51.2
- All pensioner	3,518	8.6	9.0	8.1
- Married couple households	13,716	33.4	34.9	33.2
- Cohabiting couple households	5,156	12.6	10.6	9.8
Lone parent households:	4,555	11.1	9.9	10.6
- with at least 1 dependent child	3,097	7.6	6.7	7.1
- all children non-dependent	1,458	3.6	3.2	3.5
Other households	1,884	4.6	6.6	8.0

Table KS105EW



Source: Adapted from data supplied by Office for National Statistics licensed under the Open Government Licence v1.0

Page

Enquiries: (01629) 538256 or email: research@derbyshire.gov.uk

## **NHS Erewash**

### Area type and code

#### Clinical Commissioning Group (E38000058)

#### Dependent children

Households with dependent children	Number of	% of	total households	
	households	This Area	East Mids	England
Households with dependent children: All ages	11,786	28.7	28.7	29.1
Households with dependent children: Age 0-4	4,583	11.2	11.2	11.8
Households with dependent children and no adult in employment	1,745	4.3	3.8	4.2
Households with one person in household with long-term health problem or disability with dependent children	1,896	4.6	4.6	4.6

				Table KS106EW
Families with dependent children	Number of families	% of all families		
		This Area	East Mids	England
Families with 1 dependent child	5,884	20.7	19.1	19.8
Families with 2 or more dependent children	5,834	20.5	22.2	23.2
Male lone parent families	423	1.5	1.3	1.4
Female lone parent families	3,028	10.7	9.9	11.0

			Table	LC1114EW
Families with dependent children by employment	Number of parents	% of population 16+		
status	aged 16+	This Area	East Mids	England
Couple families with dependent children:				
- 1 adult in employment	3,618	51.1	5.3	5.7
- 2 adults in employment	11,850	167.4	14.9	14.2
- No adult in employment	1,063	15.0	1.3	1.3
Lone parent families with dependent children:				
- 1 adult in employment	2,083	29.4	2.5	2.5
- No adult in employment	1,367	19.3	1.5	1.7

Total dependent children	Dependent children		
	This Area	East Mids	England
Total dependent children	19,736	960,184	11,437,443

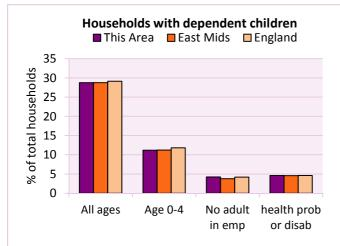
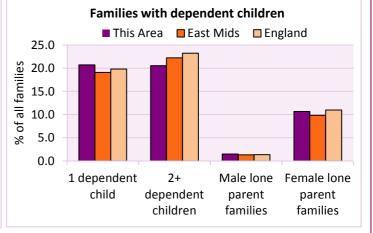


Table QS118EW

Table LC1601EW



Page 2

Source: Adapted from data supplied by Office for National Statistics licensed under the Open Government Licence v1.0

DERBYSHIRE County Council

Enquiries: (01629) 538256 or email: research@derbyshire.gov.uk

## **NHS Erewash**

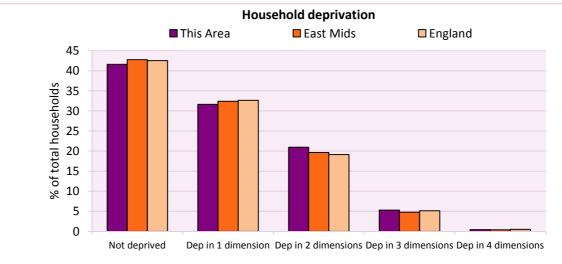
#### Area type and code Clinical Commissioning Group (E38000058)

#### Deprivation

The Census measure of deprivation uses the following four dimensions:

**Employment** - Where any member of the household who is not a full-time student is either unemployed or long-term sick; **Education** - Where no member of the household has at least a level 2 qualification, and no member of the household aged 16-18 is a full-time student; **Health and disability** - If any member of the household has 'bad or very bad' general health or has a long term health problem; and **Housing** - The household's accommodation is ether overcrowded (with an occupancy rating -1 or less), is in a shared dwelling, or has no central heating. A household is classified as being deprived in one to four of of these dimensions in any combination.

Household deprivation	Number of	%	of total households	
(Census classification)	households	This Area	East Mids	England
Not deprived in any dimension	17,074	41.6	42.8	42.5
Deprived in one dimension	12,989	31.7	32.4	32.7
Deprived in 2 dimensions	8,594	21.0	19.6	19.1
Deprived in 3 dimensions	2,177	5.3	4.8	5.1
Deprived in 4 dimensions	179	0.4	0.4	0.5



#### Car availablity

Car availablity	Number of	%	% of total households	
Number of cars or vans in household	households	This Area	East Mids	England
0	9,892	24.1	22.1	25.8
1	18,160	44.3	42.5	42.2
2	10,378	25.3	27.4	24.7
3	1,980	4.8	6.0	5.5
4+	603	1.5	2.0	1.9
Total number of cars or vans	Number of	Average n	Average number of cars per household	
	cars/vans	This Area	East Mids	England
	47,544	1.2	1.2	1.2



Source: Adapted from data supplied by Office for National Statistics licensed under the Open Government Licence v1.0

Table KS404EW

Page

Enquiries: (01629) 538256 or email: research@derbyshire.gov.uk

Table QS119EW

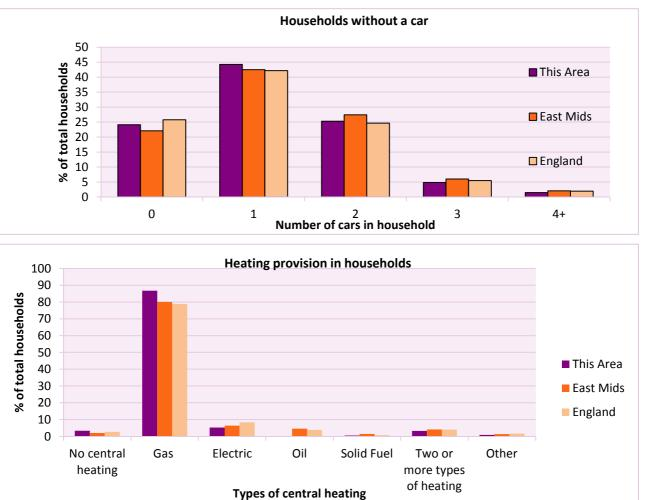
## NHS Erewash

#### Area type and code

Clinical Commissioning Group (E38000058)

Central heating provision in household	Number of	% of household	ds with one usual re	esident
	households	This Area	East Mids	England
No central heating	1,379	3.4	2.0	2.7
Has Central Heating of which	39,634	96.6	98.0	97.3
- Gas	35,548	86.7	80.1	78.8
<ul> <li>Electric including storage heaters</li> </ul>	2,146	5.2	6.4	8.3
- Oil	53	0.1	4.6	3.8
- Solid fuel (wood, coal)	212	0.5	1.4	0.7
- Other and more than one type of heating	1,675	4.1	5.5	5.7

Table QS415EW



For an **explanation** of the various terms used in these tables, please see the accompanying **Glossary**. There is also a **Summary** profile, and there are other extension profiles covering the following topics:-

Population, Economic Activity, Equalities, Health, Households and Housing.

**Profiles** in Adobe Acrobat (pdf) format can be downloaded from the Derbyshire Observatory web site, which also provides interactive maps and charts - http://observatory.derbyshire.gov.uk

Version: 2.0



Source: Adapted from data supplied by Office for National Statistics licensed under the Open Government Licence v1.0



Enquiries: (01629) 538256 or email: research@derbyshire.gov.uk