

Policy & Research Division, Derbyshire County Council

Derbyshire

Area type and code County (E10000007)

Total households

Total population resident in households	Total number of households	Total number of families in households
760,840	332,637	233,208

A family is defined as a group of people who are either a:

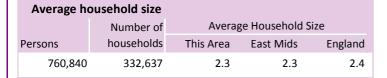
- married, same-sex civil partnership, or cohabiting couple, with or without child(ren)
- lone parent with child(ren)
- married, same-sex civil partnership, or cohabiting couple with grandchild(ren) but with no children present from the intervening generation
- single grandparent with grandchild(ren) but no children present from the intervening generation

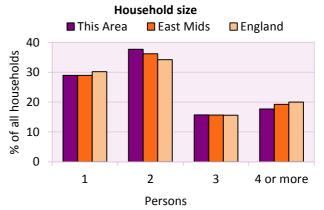
Children in couple families need not belong to both members of the couple.

For single or couple grandparents with grandchildren present, the children of the grandparent(s) may also be present if they are not parents or grandparents of the youngest generation present.

Household size

Household	l size					
	Number of	% of total households				
Persons	households	This Area	East Mids	England		
1	96,233	28.9	29.0	30.2		
2	125,403	37.7	36.2	34.2		
3	52,206	15.7	15.6	15.6		
4 or more	58,795	17.7	19.2	20.0		





Household composition

Household composition	Number of	%	% of total households	
	households	This Area	East Midlands	England
One person households:	96,233	28.9	29.0	30.2
- Pensioner	43,270	13.0	12.3	12.4
- Other	52,963	15.9	16.7	17.9
One family households:	190,224	57.2	54.5	51.2
- All pensioner	31,936	9.6	9.0	8.1
- Married couple households	120,932	36.4	34.9	33.2
- Cohabiting couple households	37,356	11.2	10.6	9.8
Lone parent households:	31,559	9.5	9.9	10.6
- with at least 1 dependent child	20,557	6.2	6.7	7.1
- all children non-dependent	11,002	3.3	3.2	3.5
Other households	14,621	4.4	6.6	8.0

Derbyshire

Area type and code County (E10000007)

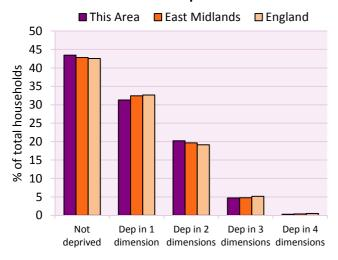
Deprivation

Household deprivation	Number of			
(Census classification)	households	This Area	East Midlands	England
Not deprived in any dimension	144,558	43.5	42.8	42.5
Deprived in one dimension	104,149	31.3	32.4	32.7
Deprived in 2 dimensions	67,248	20.2	19.6	19.1
Deprived in 3 dimensions	15,645	4.7	4.8	5.1
Deprived in 4 dimensions	1,037	0.3	0.4	0.5

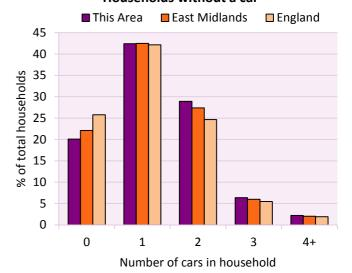
The Census measure of deprivation uses the following four dimensions:

Employment - Where any member of the household who is not a full-time student is either unemployed or long-term sick; **Education** - Where no member of the household has at least a level 2 qualification, and no member of the household aged 16-18 is a full-time student; **Health and disability** - If any member of the household has 'bad or very bad' general health or has a long term health problem; and **Housing** - The household's accommodation is ether overcrowded (with an occupancy rating -1 or less), is in a shared dwelling, or has no central heating. A household is classified as being deprived in one to four of of these dimensions in any combination.

Household deprivation



Households without a car



Car availablity

Car availablity	Number of			
Number of cars or vans in household	households	This Area	East Midlands	England
0	66,832	20.1	22.1	25.8
1	141,123	42.4	42.5	42.2
2	96,191	28.9	27.4	24.7
3	21,156	6.4	6.0	5.5
4+	7,335	2.2	2.0	1.9
Total number of cars or vans	Number of	Average n	Average number of cars per household	
	cars/vans	This Area	East Midlands	England
	429,770	1.3	1.2	1.2

Derbyshire

Area type and code County (E10000007)

Dependent children

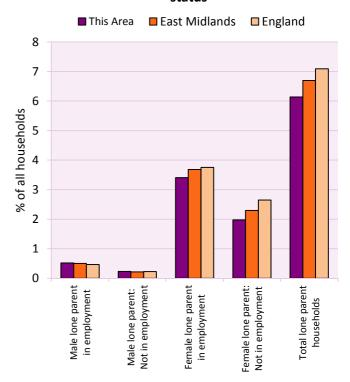
Households with dependent children	Number of	% (of total households	
	households	This Area	East Midlands	England
Households with dependent children: All ages	91,923	27.6	28.7	29.1
Households with dependent children: Age 0-4	33,225	10.0	11.2	11.8
Households with dependent children and no adult in employment	11,193	3.4	3.8	4.2
Households with one person in household with long-term health problem or disability with dependent children	15,007	4.5	4.6	4.6

Lone parent households with dependent children	Number of	% (of total households	
by employment status	households	This Area	East Midlands	England
Lone parent households with dependent children:				
- Male lone parent: In part-time employment	316	0.1	0.1	0.1
- Male lone parent: In full-time employment	1,419	0.4	0.4	0.4
- Male lone parent: Not in employment	781	0.2	0.2	0.2
- Female lone parent: In part-time employment	7,010	2.1	2.3	2.3
- Female lone parent: In full-time employment	4,327	1.3	1.4	1.5
- Female lone parent: Not in employment	6,566	2.0	2.3	2.6
Total lone parent households with dependent children	20,419	6.1	6.7	7.1

Households with dependent children

This Area Beast Midlands Bengland Sepond In Property of the Area Beast Midlands Bengland Age 0-4 Age 0-4 Age 0-4 Age 0-4 Age of the Area Beast Midlands Bengland Age 0-4 Ag

Lone parent households by employment status





Derbyshire

Area type and code County (E10000007)

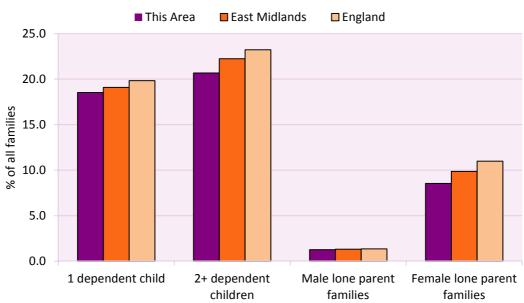
Dependent children continued

Families with dependent children	Number of families	% of all families		
	Number of families	This Area	East Midlands	East Midlands
Families with 1 dependent child	43,225	18.5	19.1	19.8
Families with 2 or more dependent children	48,229	20.7	22.2	23.2
Male lone parent families	2,960	1.3	1.3	1.4
Female Ione parent families	19,945	8.6	9.9	11.0

Families with dependent children by employment	Number of parents	% of population 16+		
status	aged 16+	This Area	East Midlands	England
Couple families with dependent children:				
- 1 adult in employment	30,241	4.8	5.3	5.7
- 2 adults in employment	99,226	15.7	14.9	14.2
- No adult in employment	7,594	1.2	1.3	1.3
Lone parent families with dependent children:				
- 1 adult in employment	14,479	2.3	2.5	2.5
- No adult in employment	8,402	1.3	1.5	1.7

Total dependent children	Dependent children		
	This Area	East Midlands	England
Total dependent children	157,571	960,184	11,437,443

Families with dependent children



For an **explanation** of the various terms used in these tables, please see the accompanying **Glossary**.

There is also a Summary profile, and there are other extension profiles covering the following topics:-Change Over Time, Economic Activity, Equalities, Health, Households and Housing.

Profiles in Adobe Acrobat (pdf) format can be downloaded from the Derbyshire Observatory web site, which also provides interactive maps and charts - http://observatory.derbyshire.gov.uk

Version: 1.0



