

Policy & Research Division, Derbyshire County Council

Tibshelf

Area type and code Parish (E04002710)

Total households

Total population resident in households	Total number of households	Total number of families in households
3,759	1,601	1,126

A family is defined as a group of people who are either a:

- married, same-sex civil partnership, or cohabiting couple, with or without child(ren)
- lone parent with child(ren)
- married, same-sex civil partnership, or cohabiting couple with grandchild(ren) but with no children present from the intervening generation
- single grandparent with grandchild(ren) but no children present from the intervening generation

Children in couple families need not belong to both members of the couple.

For single or couple grandparents with grandchildren present, the children of the grandparent(s) may also be present if they are not parents or grandparents of the youngest generation present.

Household size

Household	l size				
	Number of % of total households				
Persons	households	This Area	Bolsover	Derbyshire	
1	469	29.3	29.0	28.9	
2	545	34.0	37.2	37.7	
3	271	16.9	16.3	15.7	
4 or more	316	19.7	17.5	17.7	

Average ho	Average household size							
Number of Average Household Size								
Persons	households	This Area	Bolsover	Derbyshire				
3,759	1,601	2.4	2.3	2.3				

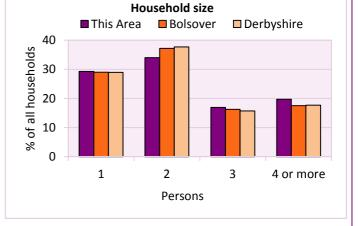


Table KS403EW

Household composition

Household composition	Number of	9	% of total households	
	households	This Area	Bolsover	Derbyshire
One person households:	469	29.3	29.0	28.9
- Pensioner	218	13.6	13.4	13.0
- Other	251	15.7	15.6	15.9
One family households:	916	57.2	56.1	57.2
- All pensioner	139	8.7	9.0	9.6
- Married couple households	571	35.7	35.1	36.4
- Cohabiting couple households	206	12.9	12.0	11.2
Lone parent households:	153	9.6	10.2	9.5
- with at least 1 dependent child	112	7.0	6.8	6.2
- all children non-dependent	41	2.6	3.4	3.3
Other households	63	3.9	4.7	4.4

Table KS105EW



Tibshelf

Area type and code Parish (E04002710)

Dependent children

Households with dependent children	Number of	% (of total households	
	households	This Area	Bolsover	Derbyshire
Households with dependent children: All ages	472	29.5	28.3	27.6
Households with dependent children: Age 0-4	168	10.5	10.4	10.0
Households with dependent children and no adult in employment	70	4.4	4.7	3.4
Households with one person in household with long-term health problem or disability with dependent children	79	4.9	5.5	4.5

Table KS106EW

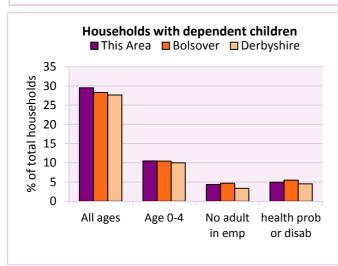
Families with dependent children	Number of families	% of all families		
	Number of families	This Area	Bolsover	Derbyshire
Families with 1 dependent child	204	18.1	20.1	18.5
Families with 2 or more dependent children	266	23.6	20.0	20.7
Male lone parent families	11	1.0	1.4	1.3
Female lone parent families	111	9.9	9.4	8.6

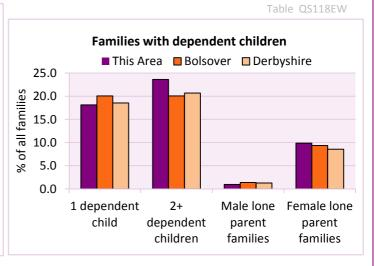
Table LC1114EW

Families with dependent children by employment	Number of parents	% of	population 16+	
status	aged 16+	This Area	Bolsover	Derbyshire
Couple families with dependent children:				
- 1 adult in employment	158	5.2	5.3	4.8
- 2 adults in employment	488	16.0	14.4	15.7
- No adult in employment	50	1.6	1.9	1.2
Lone parent families with dependent children:				
- 1 adult in employment	71	2.3	2.2	2.3
- No adult in employment	51	1.7	1.7	1.3

Table LC1601EW

Total dependent children	Dependent children		
	This Area	Bolsover	Derbyshire
Total dependent children	825	15,750	157,571





Page



Tibshelf

Area type and code
Parish (E04002710)

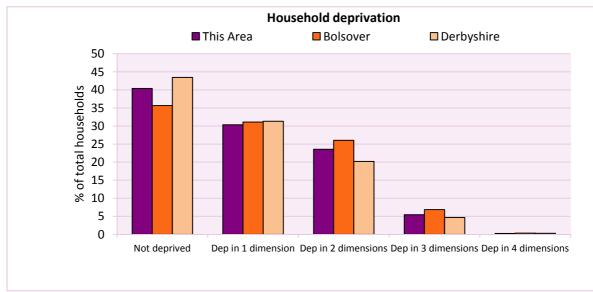
Deprivation

The Census measure of deprivation uses the following four dimensions:

Employment - Where any member of the household who is not a full-time student is either unemployed or long-term sick; **Education** - Where no member of the household has at least a level 2 qualification, and no member of the household aged 16-18 is a full-time student; **Health and disability** - If any member of the household has 'bad or very bad' general health or has a long term health problem; and **Housing** - The household's accommodation is ether overcrowded (with an occupancy rating -1 or less), is in a shared dwelling, or has no central heating. A household is classified as being deprived in one to four of of these dimensions in any combination.

Household deprivation	Number of	% of total households		
(Census classification)	households	This Area	Bolsover	Derbyshire
Not deprived in any dimension	647	40.4	35.6	43.5
Deprived in one dimension	486	30.4	31.1	31.3
Deprived in 2 dimensions	377	23.5	26.0	20.2
Deprived in 3 dimensions	87	5.4	6.9	4.7
Deprived in 4 dimensions	4	0.2	0.3	0.3

Table QS119EW



Car availablity

Car availablity	Number of	%	of total households	
Number of cars or vans in household	households	This Area	Bolsover	Derbyshire
0	323	20.2	23.4	20.1
1	659	41.2	42.6	42.4
2	445	27.8	26.3	28.9
3	130	8.1	5.8	6.4
4+	44	2.7	1.9	2.2
Total number of cars or vans	Number of	Average number of cars per household		ousehold
	cars/vans	This Area	Bolsover	Derbyshire
	2,130	1.3	1.2	1.3

Table KS404EW

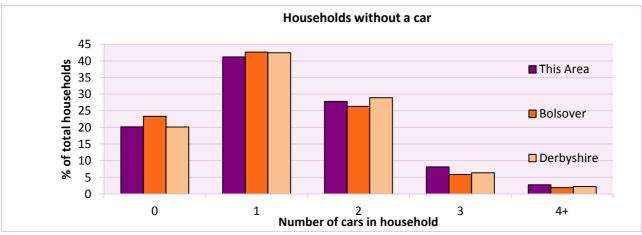


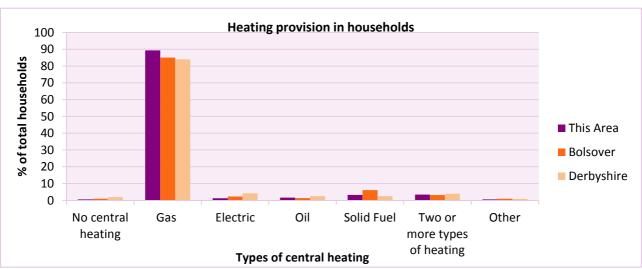
Tibshelf

Area type and code Parish (E04002710)

Central heating provision in household	Number of	% of household	ls with one usual	resident
	households	This Area	Bolsover	Derbyshire
No central heating	9	0.6	1.0	2.0
Has Central Heating	1,592	99.4	99.0	98.0
of which				
- Gas	1,429	89.3	85.0	83.9
 Electric including storage heaters 	20	1.2	2.3	4.2
- Oil	26	1.6	1.4	2.6
- Solid fuel (wood, coal)	52	3.2	6.1	2.5
- Other and more than one type of heating	65	4.1	4.2	4.8

Table QS415EW





For an **explanation** of the various terms used in these tables, please see the accompanying **Glossary**.

There is also a Summary profile, and there are other extension profiles covering the following topics:-Population, Economic Activity, Equalities, Health, Households and Housing.

Profiles in Adobe Acrobat (pdf) format can be downloaded from the Derbyshire Observatory web site, which also provides interactive maps and charts - http://observatory.derbyshire.gov.uk

Version: 2.0



