

Policy & Research Division, Derbyshire County Council

Whitwell

Area type and code

Parish (E04012164)

Total households

Total population resident in households	Total number of households	Total number of families in households
3,857	1,739	1,209

A family is defined as a group of people who are either a:

- married, same-sex civil partnership, or cohabiting couple, with or without child(ren)
- lone parent with child(ren)
- married, same-sex civil partnership, or cohabiting couple with grandchild(ren) but with no children present from the intervening generation
- single grandparent with grandchild(ren) but no children present from the intervening generation

Children in couple families need not belong to both members of the couple.

For single or couple grandparents with grandchildren present, the children of the grandparent(s) may also be present if they are not parents or grandparents of the youngest generation present.

Household size

Household	l size					
	Number of	of % of total households				
Persons	households	This Area	Bolsover	Derbyshire		
1	524	30.1	29.0	28.9		
2	676	38.9	37.2	37.7		
3	251	14.4	16.3	15.7		
4 or more	288	16.6	17.5	17.7		

Average h	Average household size							
	Number of	er of Average Household Size						
Persons	households	This Area	Bolsover	Derbyshire				
3,857	1,739	2.2	2.3	2.3				

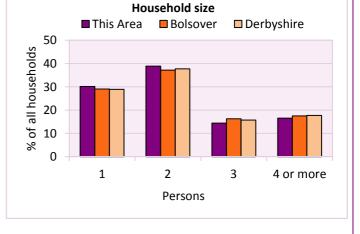


Table KS403EW

Household composition

Household composition	Number of	9	% of total households	
	households	This Area	Bolsover	Derbyshire
One person households:	524	30.1	29.0	28.9
- Pensioner	262	15.1	13.4	13.0
- Other	262	15.1	15.6	15.9
One family households:	988	56.8	56.1	57.2
- All pensioner	172	9.9	9.0	9.6
- Married couple households	626	36.0	35.1	36.4
- Cohabiting couple households	190	10.9	12.0	11.2
Lone parent households:	171	9.8	10.2	9.5
- with at least 1 dependent child	116	6.7	6.8	6.2
- all children non-dependent	55	3.2	3.4	3.3
Other households	56	3.2	4.7	4.4

Table KS105EW



Whitwell

Area type and code

Parish (E04012164)

Dependent children

Households with dependent children	Number of	%	of total households	5
	households	This Area	Bolsover	Derbyshire
Households with dependent children: All ages	451	25.9	28.3	27.6
Households with dependent children: Age 0-4	165	9.5	10.4	10.0
Households with dependent children and no adult in employment	70	4.0	4.7	3.4
Households with one person in household with long-term health problem or disability with dependent children	105	6.0	5.5	4.5

Table KS106EW

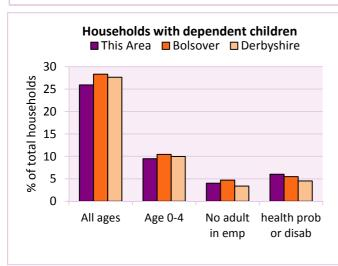
Number of families	% (of all families	
Number of families	This Area	Bolsover	Derbyshire
217	17.9	20.1	18.5
232	19.2	20.0	20.7
18	1.5	1.4	1.3
107	8.9	9.4	8.6
	232 18	Number of families This Area 217 17.9 232 19.2 18 1.5	This Area Bolsover 217 17.9 20.1 232 19.2 20.0 18 1.5 1.4

Table LC1114EW

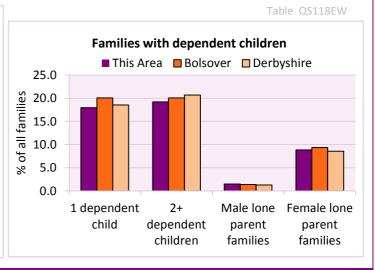
Families with dependent children by employment	Number of parents	% of population 16+		
status	aged 16+	This Area	Bolsover	Derbyshire
Couple families with dependent children:				
- 1 adult in employment	156	4.8	5.3	4.8
- 2 adults in employment	446	13.6	14.4	15.7
- No adult in employment	46	1.4	1.9	1.2
Lone parent families with dependent children:				
- 1 adult in employment	74	2.3	2.2	2.3
- No adult in employment	51	1.6	1.7	1.3

Table LC1601EW

Total dependent children	Dependent children		
	This Area	Bolsover	Derbyshire
Total dependent children	740	15,750	157,571



Page



Source: Adapted from data supplied by Office for National Statistics licensed under the Open Government Licence v1.0

Enquiries: (01629) 538256 or email: research@derbyshire.gov.uk

Whitwell

Area type and code
Parish (E04012164)

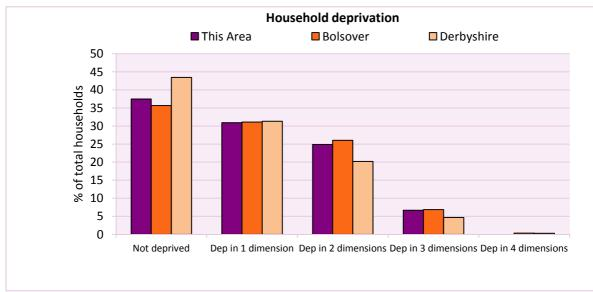
Deprivation

The Census measure of deprivation uses the following four dimensions:

Employment - Where any member of the household who is not a full-time student is either unemployed or long-term sick; **Education** - Where no member of the household has at least a level 2 qualification, and no member of the household aged 16-18 is a full-time student; **Health and disability** - If any member of the household has 'bad or very bad' general health or has a long term health problem; and **Housing** - The household's accommodation is ether overcrowded (with an occupancy rating -1 or less), is in a shared dwelling, or has no central heating. A household is classified as being deprived in one to four of of these dimensions in any combination.

Household deprivation	Number of	% of total households		
(Census classification)	households	This Area	Bolsover	Derbyshire
Not deprived in any dimension	652	37.5	35.6	43.5
Deprived in one dimension	538	30.9	31.1	31.3
Deprived in 2 dimensions	433	24.9	26.0	20.2
Deprived in 3 dimensions	116	6.7	6.9	4.7
Deprived in 4 dimensions	0	0.0	0.3	0.3

Table QS119EW



Car availablity

Car availablity	Number of	% of	% of total households	
Number of cars or vans in household	households	This Area	Bolsover	Derbyshire
0	381	21.9	23.4	20.1
1	706	40.6	42.6	42.4
2	496	28.5	26.3	28.9
3	118	6.8	5.8	6.4
4+	38	2.2	1.9	2.2
Total number of cars or vans	Number of	Average number of cars per household		sehold
	cars/vans	This Area	Bolsover	Derbyshire
	2,222	1.3	1.2	1.3

Table KS404EW



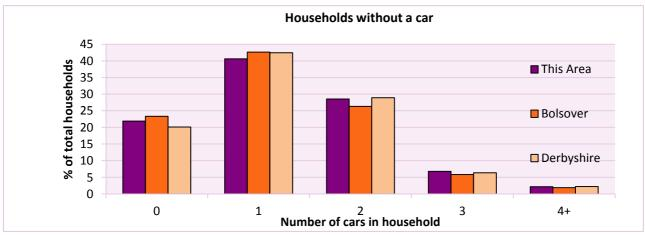
Whitwell

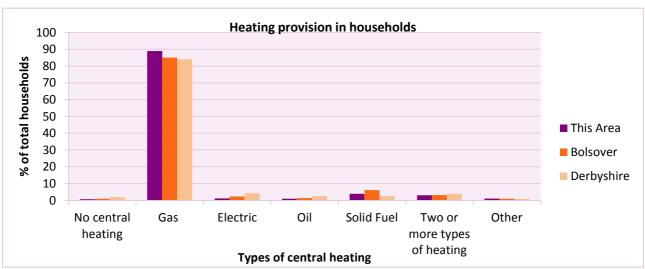
Area type and code

Parish (E04012164)

Central heating provision in household	Number of	% of household	s with one usual	resident
	households	This Area	Bolsover	Derbyshire
No central heating	13	0.7	1.0	2.0
Has Central Heating of which	1,726	99.3	99.0	98.0
- Gas	1,546	88.9	85.0	83.9
 Electric including storage heaters 	21	1.2	2.3	4.2
- Oil	18	1.0	1.4	2.6
- Solid fuel (wood, coal)	69	4.0	6.1	2.5
- Other and more than one type of heating	72	4.1	4.2	4.8

Table QS415EW





For an **explanation** of the various terms used in these tables, please see the accompanying **Glossary**.

There is also a Summary profile, and there are other extension profiles covering the following topics:-Population, Economic Activity, Equalities, Health, Households and Housing.

Profiles in Adobe Acrobat (pdf) format can be downloaded from the Derbyshire Observatory web site, which also provides interactive maps and charts - http://observatory.derbyshire.gov.uk

Version: 2.0



