Policy & Research Division, Derbyshire County Council

Baslow and Bubnell

Area type and code Parish (E04002722)

Total households Total population resident in households Total number of households Total number of families in households 1,172 368 549 A family is defined as a group of people who are either a: • married, same-sex civil partnership, or cohabiting couple, with or without child(ren) lone parent with child(ren) • married, same-sex civil partnership, or cohabiting couple with grandchild(ren) but with no children present from the intervening generation • single grandparent with grandchild(ren) but no children present from the intervening generation Children in couple families need not belong to both members of the couple. For single or couple grandparents with grandchildren present, the children of the grandparent(s) may also be present if they are not parents or grandparents of the youngest generation present. Household size **Household size**

	Number of	% of to	lds	
Persons	households	This Area	D. Dales	Derbyshire
1	175	31.9	28.9	28.9
2	239	43.5	40.0	37.7
3	49	8.9	13.6	15.7
4 or more	86	15.7	17.5	17.7
,			Table	

This Area

2.1

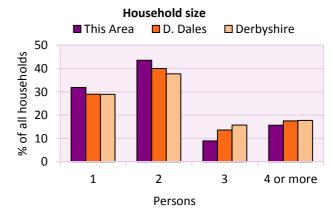


Table KS403EW

Derbyshire

2.3

Average Household Size

D. Dales

2.3

Household composition

Average household size

1,172

Persons

Number of

households

549

Household composition	Number of	%	% of total households		
	households	This Area	D. Dales	Derbyshire	
One person households:	175	31.9	28.9	28.9	
- Pensioner	119	21.7	15.1	13.0	
- Other	56	10.2	13.8	15.9	
One family households:	333	60.7	59.4	57.2	
- All pensioner	111	20.2	11.8	9.6	
- Married couple households	198	36.1	38.7	36.4	
- Cohabiting couple households	24	4.4	8.9	11.2	
Lone parent households:	24	4.4	7.4	9.5	
- with at least 1 dependent child	14	2.6	4.5	6.2	
- all children non-dependent	10	1.8	2.9	3.3	
Other households	17	3.1	4.2	4.4	

Table KS105EW

Page



Source: Adapted from data supplied by Office for National Statistics licensed under the Open Government Licence v1.0

Enquiries: (01629) 538256 or email: research@derbyshire.gov.uk

Baslow and Bubnell

Area type and code Parish (E04002722)

Dependent children

Households with dependent children	Number of	% of total households		
	households	This Area	D. Dales	Derbyshire
Households with dependent children: All ages	110	20.0	24.9	27.6
Households with dependent children: Age 0-4	39	7.1	7.9	10.0
Households with dependent children and no adult in employment	3	0.5	1.8	3.4
Households with one person in household with long-term health problem or disability with dependent children	13	2.4	3.7	4.5

				Table KS106EW
Families with dependent children	Number of families	% of all families		
		This Area	D. Dales	Derbyshire
Families with 1 dependent child	38	10.3	15.0	18.5
Families with 2 or more dependent children	72	19.6	20.5	20.7
Male lone parent families	2	0.5	1.1	1.3
Female lone parent families	13	3.5	5.9	8.6

			Tabl	e LC1114EW
Families with dependent children by employment	Number of parents	% of population 16+		
status	aged 16+	This Area	D. Dales	Derbyshire
Couple families with dependent children:				
- 1 adult in employment	50	5.0	4.1	4.8
- 2 adults in employment	138	13.9	15.8	15.7
- No adult in employment	2	0.2	0.7	1.2
Lone parent families with dependent children:				
- 1 adult in employment	13	1.3	1.8	2.3
- No adult in employment	2	0.2	0.7	1.3

Total dependent children	Dependent children		
	This Area	D. Dales	Derbyshire
Total dependent children	209	13,607	157,571

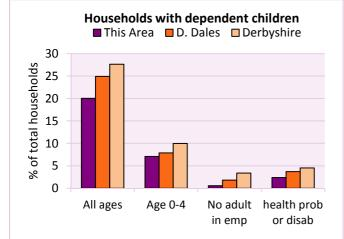
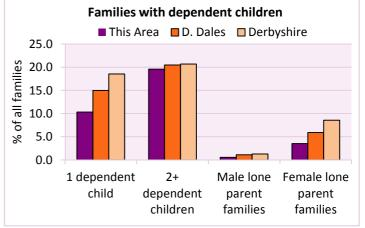


Table QS118EW

Table LC1601EW





Source: Adapted from data supplied by Office for National Statistics licensed under the Open Government Licence v1.0

Enquiries: (01629) 538256 or email: research@derbyshire.gov.uk

DERBYSHIRE County Council Improving life for local people

Baslow and Bubnell

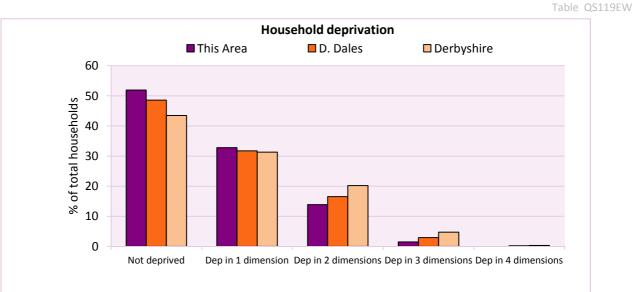
Area type and code Parish (E04002722)

Deprivation

The Census measure of deprivation uses the following four dimensions:

Employment - Where any member of the household who is not a full-time student is either unemployed or long-term sick; **Education** - Where no member of the household has at least a level 2 qualification, and no member of the household aged 16-18 is a full-time student; **Health and disability** - If any member of the household has 'bad or very bad' general health or has a long term health problem; and **Housing** - The household's accommodation is ether overcrowded (with an occupancy rating -1 or less), is in a shared dwelling, or has no central heating. A household is classified as being deprived in one to four of of these dimensions in any combination.

Household deprivation	Number of	%	6 of total households	
(Census classification)	households	This Area	D. Dales	Derbyshire
Not deprived in any dimension	285	51.9	48.6	43.5
Deprived in one dimension	180	32.8	31.7	31.3
Deprived in 2 dimensions	76	13.8	16.5	20.2
Deprived in 3 dimensions	8	1.5	2.9	4.7
Deprived in 4 dimensions	0	0.0	0.2	0.3



Car availablity

Car availablity	Number of	% c	of total households	
Number of cars or vans in household	households	This Area	D. Dales	Derbyshire
0	61	11.1	14.8	20.1
1	208	37.9	40.3	42.4
2	210	38.3	33.3	28.9
3	49	8.9	8.2	6.4
4+	21	3.8	3.5	2.2
Total number of cars or vans	Number of	Average number of cars per household		usehold
	cars/vans	This Area	D. Dales	Derbyshire
	871	1.6	1.5	1.3

Table KS404EW



Source: Adapted from data supplied by Office for National Statistics licensed under the Open Government Licence v1.0



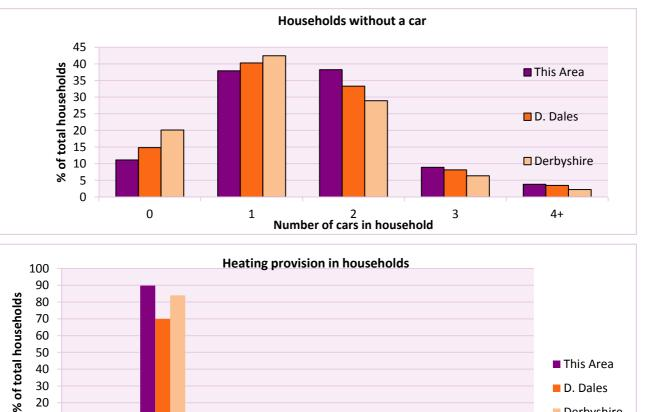
Enquiries: (01629) 538256 or email: research@derbyshire.gov.uk

Baslow and Bubnell

Area type and code Parish (E04002722)

Central heating provision in household	Number of	% of households with one usual resident		
	households	This Area	D. Dales	Derbyshire
No central heating	12	2.2	2.4	2.0
Has Central Heating of which	537	97.8	97.6	98.0
- Gas	493	89.8	70.0	83.9
 Electric including storage heaters 	11	2.0	5.5	4.2
- Oil	9	1.6	11.2	2.6
- Solid fuel (wood, coal)	4	0.7	2.8	2.5
- Other and more than one type of heating	20	3.6	8.1	4.8

Table QS415EW



For an **explanation** of the various terms used in these tables, please see the accompanying Glossary. There is also a Summary profile, and there are other extension profiles covering the following topics:-Population, Economic Activity, Equalities, Health, Households and Housing.

Oil

Types of central heating

Electric

Profiles in Adobe Acrobat (pdf) format can be downloaded from the Derbyshire Observatory web site, which also provides interactive maps and charts - http://observatory.derbyshire.gov.uk

Solid Fuel

Version: 2.0

This Area

D. Dales

Other

Two or

more types of heating

Derbyshire



40 30

20

10 0

No central

heating

Gas

Source: Adapted from data supplied by Office for National Statistics licensed under the Open Government Licence v1.0

Enquiries: (01629) 538256 or email: research@derbyshire.gov.uk