

Policy & Research Division, Derbyshire County Council

Hulland

Area type and code Ward (E05003356)

Total households

Total population resident in households	Total number of households	Total number of families in households
1,774	758	598

A family is defined as a group of people who are either a:

- married, same-sex civil partnership, or cohabiting couple, with or without child(ren)
- lone parent with child(ren)
- married, same-sex civil partnership, or cohabiting couple with grandchild(ren) but with no children present from the intervening generation
- single grandparent with grandchild(ren) but no children present from the intervening generation

Children in couple families need not belong to both members of the couple.

For single or couple grandparents with grandchildren present, the children of the grandparent(s) may also be present if they are not parents or grandparents of the youngest generation present.

Household size

Household	l size				
	Number of % of total households				
Persons	households	This Area	D. Dales	Derbyshire	
1	162	21.4	28.9	28.9	
2	357	47.1	40.0	37.7	
3	108	14.2	13.6	15.7	
4 or more	131	17.3	17.5	17.7	

Average h	Average household size							
	Number of Average Household Size							
Persons	households	This Area	D. Dales	Derbyshire				
1,774	758	2.3	2.3	2.3				

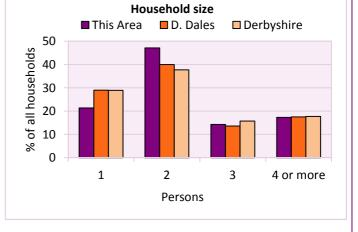


Table KS403EW

Household composition

Household composition	Number of	9	% of total households	
	households	This Area	D. Dales	Derbyshire
One person households:	162	21.4	28.9	28.9
- Pensioner	88	11.6	15.1	13.0
- Other	74	9.8	13.8	15.9
One family households:	519	68.5	59.4	57.2
- All pensioner	108	14.2	11.8	9.6
- Married couple households	359	47.4	38.7	36.4
- Cohabiting couple households	52	6.9	8.9	11.2
Lone parent households:	54	7.1	7.4	9.5
- with at least 1 dependent child	33	4.4	4.5	6.2
- all children non-dependent	21	2.8	2.9	3.3
Other households	23	3.0	4.2	4.4

Table KS105EW



Hulland

Area type and code Ward (E05003356)

Dependent children

Households with dependent children	Number of	% of total households		
	households	This Area	D. Dales	Derbyshire
Households with dependent children: All ages	195	25.7	24.9	27.6
Households with dependent children: Age 0-4	65	8.6	7.9	10.0
Households with dependent children and no adult in employment	9	1.2	1.8	3.4
Households with one person in household with long-term health problem or disability with dependent children	30	4.0	3.7	4.5

Table KS106EW

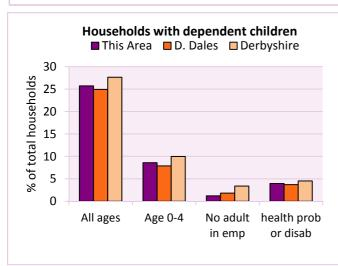
				TUDIC ROLOULVV
Families with dependent children	Number of families	% c	f all families	
	Number of families	This Area	D. Dales	Derbyshire
Families with 1 dependent child	79	13.2	15.0	18.5
Families with 2 or more dependent children	115	19.2	20.5	20.7
Male lone parent families	8	1.3	1.1	1.3
Female lone parent families	25	4.2	5.9	8.6
·	8 25			

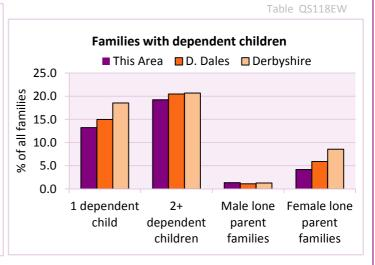
Table LC1114EW

Families with dependent children by employment	Number of parents	% of population 16+		
status	aged 16+	This Area	D. Dales	Derbyshire
Couple families with dependent children:				
- 1 adult in employment	70	2.2	4.1	4.8
- 2 adults in employment	250	7.8	15.8	15.7
- No adult in employment	2	0.1	0.7	1.2
Lone parent families with dependent children:				
- 1 adult in employment	24	0.7	1.8	2.3
- No adult in employment	9	0.3	0.7	1.3

Table LC1601EW

Total dependent children	Dependent children		
	This Area	D. Dales	Derbyshire
Total dependent children	339	13,607	157,571





DERBYSHIRE County Council Improving life for local people

Hulland

Area type and code
Ward (E05003356)

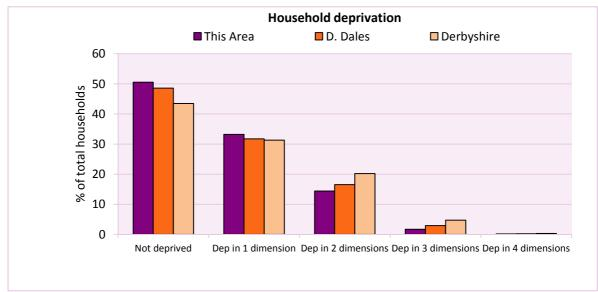
Deprivation

The Census measure of deprivation uses the following four dimensions:

Employment - Where any member of the household who is not a full-time student is either unemployed or long-term sick; **Education** - Where no member of the household has at least a level 2 qualification, and no member of the household aged 16-18 is a full-time student; **Health and disability** - If any member of the household has 'bad or very bad' general health or has a long term health problem; and **Housing** - The household's accommodation is ether overcrowded (with an occupancy rating -1 or less), is in a shared dwelling, or has no central heating. A household is classified as being deprived in one to four of of these dimensions in any combination.

Household deprivation	Number of	% of total households		
(Census classification)	households	This Area	D. Dales	Derbyshire
Not deprived in any dimension	383	50.5	48.6	43.5
Deprived in one dimension	252	33.2	31.7	31.3
Deprived in 2 dimensions	109	14.4	16.5	20.2
Deprived in 3 dimensions	13	1.7	2.9	4.7
Deprived in 4 dimensions	1	0.1	0.2	0.3

Table QS119EW



Car availablity

Car availablity	Number of	%	% of total households		
Number of cars or vans in household	households	This Area	D. Dales	Derbyshire	
0	49	6.5	14.8	20.1	
1	274	36.1	40.3	42.4	
2	309	40.8	33.3	28.9	
3	88	11.6	8.2	6.4	
4+	38	5.0	3.5	2.2	
Total number of cars or vans	Number of	Average number of cars per household		ousehold	
	cars/vans	This Area	D. Dales	Derbyshire	
	1,317	1.7	1.5	1.3	

Table KS404EW

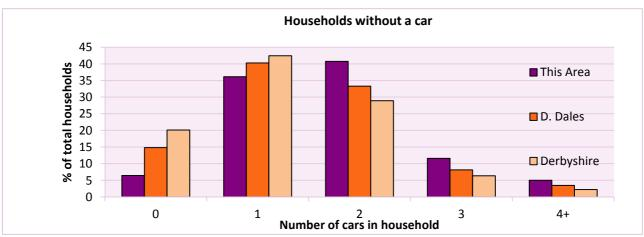


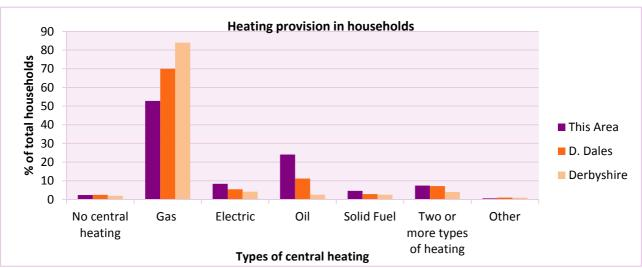
Hulland

Area type and code Ward (E05003356)

Central heating provision in household	Number of	% of household	s with one usual	resident
	households	This Area	D. Dales	Derbyshire
No central heating	18	2.4	2.4	2.0
Has Central Heating of which	740	97.6	97.6	98.0
- Gas	400	52.8	70.0	83.9
 Electric including storage heaters 	63	8.3	5.5	4.2
- Oil	182	24.0	11.2	2.6
- Solid fuel (wood, coal)	35	4.6	2.8	2.5
- Other and more than one type of heating	60	7.9	8.1	4.8

Table QS415EW





For an **explanation** of the various terms used in these tables, please see the accompanying **Glossary**.

There is also a Summary profile, and there are other extension profiles covering the following topics:-Population, Economic Activity, Equalities, Health, Households and Housing.

Profiles in Adobe Acrobat (pdf) format can be downloaded from the Derbyshire Observatory web site, which also provides interactive maps and charts - http://observatory.derbyshire.gov.uk

Version: 2.0



