Policy & Research Division, Derbyshire County Council

Matlock All Saints

Area type and code Ward (E05003360)

Total households Total population resident in households Total number of households Total number of families in households 5,284 1,605 2,435 A family is defined as a group of people who are either a: • married, same-sex civil partnership, or cohabiting couple, with or without child(ren) lone parent with child(ren) • married, same-sex civil partnership, or cohabiting couple with grandchild(ren) but with no children present from the intervening generation • single grandparent with grandchild(ren) but no children present from the intervening generation Children in couple families need not belong to both members of the couple. For single or couple grandparents with grandchildren present, the children of the grandparent(s) may also be present if they are not parents or grandparents of the youngest generation present. Household size **Household size** Household size % of total households Number of D. Dales Derbyshire This Area households Persons This Area D. Dales Derbyshire 50 % of all households 776 1 31.9 28.9 28.9 40 2 944 38.8 40.0 37.7 30 3 350 14.4 13.6 15.7 20 4 or more 365 15.0 17.5 17.7 10 Average household size 0 Number of Average Household Size 1 2 3 4 or more households This Area D. Dales Derbyshire Persons Persons 5,284 2,435 2.2 2.3 2.3 Table KS403EW

Household composition

Household composition	Number of % of total households			
	households	This Area	D. Dales	Derbyshire
One person households:	776	31.9	28.9	28.9
- Pensioner	315	12.9	15.1	13.0
- Other	461	18.9	13.8	15.9
One family households:	1,372	56.3	59.4	57.2
- All pensioner	235	9.7	11.8	9.6
- Married couple households	902	37.0	38.7	36.4
- Cohabiting couple households	235	9.7	8.9	11.2
Lone parent households:	180	7.4	7.4	9.5
- with at least 1 dependent child	117	4.8	4.5	6.2
- all children non-dependent	63	2.6	2.9	3.3
Other households	107	4.4	4.2	4.4

Table KS105EW

Page



Source: Adapted from data supplied by Office for National Statistics licensed under the Open Government Licence v1.0

Enquiries: (01629) 538256 or email: research@derbyshire.gov.uk

Matlock All Saints

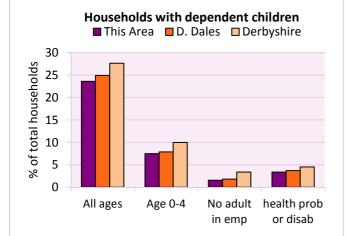
Dependent children

Households with dependent children	Number of	% of total households		
	households	This Area	D. Dales	Derbyshire
Households with dependent children: All ages	575	23.6	24.9	27.6
Households with dependent children: Age 0-4	182	7.5	7.9	10.0
Households with dependent children and no adult in employment	38	1.6	1.8	3.4
Households with one person in household with long-term health problem or disability with dependent children	82	3.4	3.7	4.5

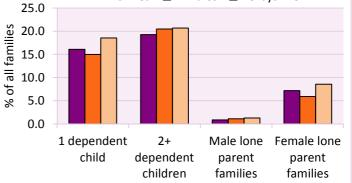
Table KS106EW Families with dependent children % of all families Number of families This Area D. Dales Derbyshire Families with 1 dependent child 258 16.1 15.0 18.5 Families with 2 or more dependent children 309 19.3 20.5 20.7 0.9 1.1 Male lone parent families 14 1.3 7.2 Female lone parent families 115 5.9 8.6

			Tabl	e LC1114EW
Families with dependent children by employment	Number of parents	% of population 16+		
status	aged 16+	This Area	D. Dales	Derbyshire
Couple families with dependent children:				
- 1 adult in employment	122	4.7	4.1	4.8
- 2 adults in employment	734	28.4	15.8	15.7
- No adult in employment	20	0.8	0.7	1.2
Lone parent families with dependent children:				
- 1 adult in employment	98	3.8	1.8	2.3
- No adult in employment	30	1.2	0.7	1.3

Total dependent children	Dependent children		
	This Area	D. Dales	Derbyshire
Total dependent children	981	13,607	157,571



Families with dependent children This Area D. Dales Derbyshire



Page 2

Source: Adapted from data supplied by Office for National Statistics licensed under the Open Government Licence v1.0

County Counci

Enquiries: (01629) 538256 or email: research@derbyshire.gov.uk

Table QS118EW

Table LC1601EW

Area type and code

Ward (E05003360)

Matlock All Saints

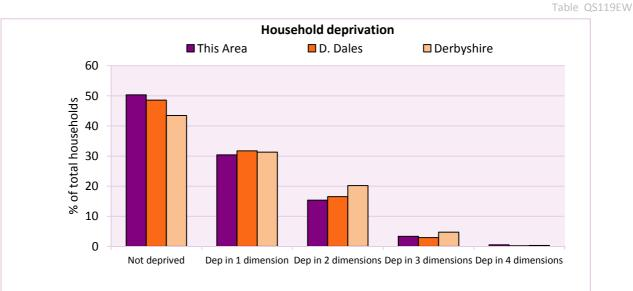
Area type and code Ward (E05003360)

Deprivation

The Census measure of deprivation uses the following four dimensions:

Employment - Where any member of the household who is not a full-time student is either unemployed or long-term sick; **Education** - Where no member of the household has at least a level 2 qualification, and no member of the household aged 16-18 is a full-time student; **Health and disability** - If any member of the household has 'bad or very bad' general health or has a long term health problem; and **Housing** - The household's accommodation is ether overcrowded (with an occupancy rating -1 or less), is in a shared dwelling, or has no central heating. A household is classified as being deprived in one to four of of these dimensions in any combination.

Household deprivation	Number of	Number of % of total households		
(Census classification)	households	This Area	D. Dales	Derbyshire
Not deprived in any dimension	1,226	50.3	48.6	43.5
Deprived in one dimension	740	30.4	31.7	31.3
Deprived in 2 dimensions	374	15.4	16.5	20.2
Deprived in 3 dimensions	82	3.4	2.9	4.7
Deprived in 4 dimensions	13	0.5	0.2	0.3



Car availablity

Car availablity	Number of	% of total households		
Number of cars or vans in household	households	This Area	D. Dales	Derbyshire
0	445	18.3	14.8	20.1
1	1,061	43.6	40.3	42.4
2	739	30.3	33.3	28.9
3	142	5.8	8.2	6.4
4+	48	2.0	3.5	2.2
Total number of cars or vans	Number of	Average numb	age number of cars per household	
	cars/vans	This Area	D. Dales	Derbyshire
	3,191	1.3	1.5	1.3

Table KS404EW



Source: Adapted from data supplied by Office for National Statistics licensed under the Open Government Licence v1.0

Page 3

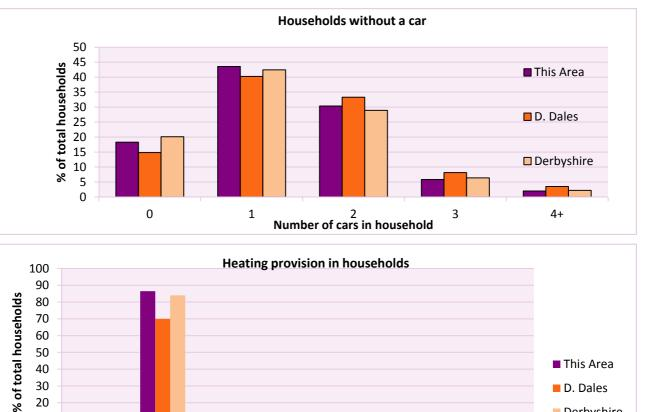
Enquiries: (01629) 538256 or email: research@derbyshire.gov.uk

Matlock All Saints

Area type and code Ward (E05003360)

Central heating provision in household	Number of	% of households with one usual resident		
	households	This Area	D. Dales	Derbyshire
No central heating	51	2.1	2.4	2.0
Has Central Heating of which	2,384	97.9	97.6	98.0
- Gas	2,104	86.4	70.0	83.9
 Electric including storage heaters 	129	5.3	5.5	4.2
- Oil	14	0.6	11.2	2.6
- Solid fuel (wood, coal)	8	0.3	2.8	2.5
- Other and more than one type of heating	129	5.3	8.1	4.8

Table QS415EW



For an **explanation** of the various terms used in these tables, please see the accompanying Glossary. There is also a Summary profile, and there are other extension profiles covering the following topics:-Population, Economic Activity, Equalities, Health, Households and Housing.

Oil

Types of central heating

Electric

Profiles in Adobe Acrobat (pdf) format can be downloaded from the Derbyshire Observatory web site, which also provides interactive maps and charts - http://observatory.derbyshire.gov.uk

Solid Fuel

Version: 2.0

Derbyshire

Other

Two or

more types of heating



10 0

No central

heating

Gas

Source: Adapted from data supplied by Office for National Statistics licensed under the Open Government Licence v1.0

Enquiries: (01629) 538256 or email: research@derbyshire.gov.uk