

Policy & Research Division, Derbyshire County Council

# **Barlow and Holmesfield**

Area type and code Ward (E05003418)

#### Total households

Total population resident in households	Total number of households	Total number of families in households
1,891	837	601

A family is defined as a group of people who are either a:

- married, same-sex civil partnership, or cohabiting couple, with or without child(ren)
- lone parent with child(ren)
- married, same-sex civil partnership, or cohabiting couple with grandchild(ren) but with no children present from the intervening generation
- single grandparent with grandchild(ren) but no children present from the intervening generation

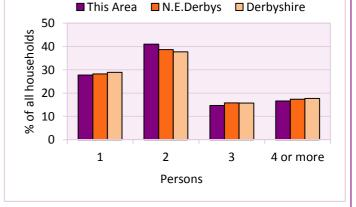
Children in couple families need not belong to both members of the couple.

For single or couple grandparents with grandchildren present, the children of the grandparent(s) may also be present if they are not parents or grandparents of the youngest generation present.

#### Household size

l size				
Number of % of total households				
households	This Area	N.E.Derbys	Derbyshire	
232	27.7	28.2	28.9	
343	41.0	38.6	37.7	
123	14.7	15.8	15.7	
139	16.6	17.3	17.7	
	Number of households 232 343 123	Number of households % of This Area   232 27.7   343 41.0   123 14.7	Number of households % of total households   This Area N.E.Derbys   232 27.7 28.2   343 41.0 38.6   123 14.7 15.8	

Average h	ousehold size					
	Number of	Average Household Size				
Persons	households	This Area	N.E.Derbys	Derbyshire		
1,891	837	2.3	2.3	2.3		



Household size

Table KS403EW

#### Household composition

Household composition	Number of	9	% of total households	
	households	This Area	N.E.Derbys	Derbyshire
One person households:	232	27.7	28.2	28.9
- Pensioner	127	15.2	14.0	13.0
- Other	105	12.5	14.2	15.9
One family households:	535	63.9	59.2	57.2
- All pensioner	119	14.2	11.4	9.6
- Married couple households	343	41.0	37.7	36.4
- Cohabiting couple households	73	8.7	10.0	11.2
Lone parent households:	47	5.6	8.7	9.5
- with at least 1 dependent child	25	3.0	5.3	6.2
- all children non-dependent	22	2.6	3.4	3.3
Other households	23	2.7	3.9	4.4

Table KS105EW



## **Barlow and Holmesfield**

Area type and code Ward (E05003418)

# Dependent children

Households with dependent children	Number of	% of total households		
	households	This Area	N.E.Derbys	Derbyshire
Households with dependent children: All ages	196	23.4	26.0	27.6
Households with dependent children: Age 0-4	69	8.2	9.0	10.0
Households with dependent children and no adult in employment	9	1.1	2.9	3.4
Households with one person in household with long-term health problem or disability with dependent children	22	2.6	4.3	4.5

Table KS106EW

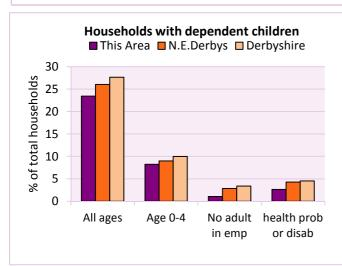
				TUDIC ROLOULVV
Families with dependent children	Number of families	%	of all families	
	Number of families	This Area	N.E.Derbys	Derbyshire
Families with 1 dependent child	83	13.8	17.2	18.5
Families with 2 or more dependent children	112	18.6	19.3	20.7
Male lone parent families	3	0.5	1.1	1.3
Female lone parent families	25	4.2	7.4	8.6

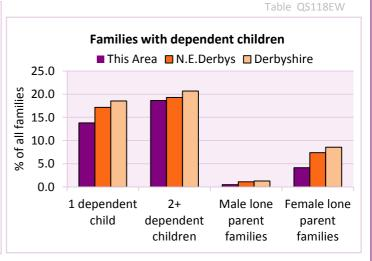
Table LC1114EW

Families with dependent children by employment	Number of parents	% of	population 16+	
status	aged 16+	This Area	N.E.Derbys	Derbyshire
Couple families with dependent children:				
- 1 adult in employment	94	5.8	4.4	4.8
- 2 adults in employment	230	14.1	15.2	15.7
- No adult in employment	10	0.6	1.2	1.2
Lone parent families with dependent children:				
- 1 adult in employment	22	1.3	2.1	2.3
- No adult in employment	6	0.4	1.1	1.3

Table LC1601EW

Total dependent children	Dependent children		
	This Area	N.E.Derbys	Derbyshire
Total dependent children	339	19,016	157,571





DERBYSHIRE County Council Improving life for local people

## **Barlow and Holmesfield**

Area type and code Ward (E05003418)

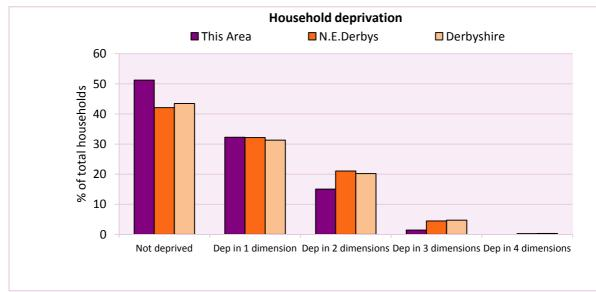
#### Deprivation

The Census measure of deprivation uses the following four dimensions:

**Employment** - Where any member of the household who is not a full-time student is either unemployed or long-term sick; **Education** - Where no member of the household has at least a level 2 qualification, and no member of the household aged 16-18 is a full-time student; **Health and disability** - If any member of the household has 'bad or very bad' general health or has a long term health problem; and **Housing** - The household's accommodation is ether overcrowded (with an occupancy rating -1 or less), is in a shared dwelling, or has no central heating. A household is classified as being deprived in one to four of of these dimensions in any combination.

Household deprivation	Number of	% of total households		
(Census classification)	households	This Area	N.E.Derbys	Derbyshire
Not deprived in any dimension	429	51.3	42.1	43.5
Deprived in one dimension	270	32.3	32.1	31.3
Deprived in 2 dimensions	126	15.1	21.0	20.2
Deprived in 3 dimensions	12	1.4	4.4	4.7
Deprived in 4 dimensions	0	0.0	0.3	0.3

Table QS119EW



## Car availablity

Car availablity	Number of	%	of total households	
Number of cars or vans in household	households	This Area	N.E.Derbys	Derbyshire
0	93	11.1	18.7	20.1
1	275	32.9	41.8	42.4
2	332	39.7	29.7	28.9
3	79	9.4	7.1	6.4
4+	58	6.9	2.6	2.2
Total number of cars or vans	Number of	Average number of cars per household		usehold
	cars/vans	This Area	N.E.Derbys	Derbyshire
	1,467	1.8	1.3	1.3

Table KS404EW

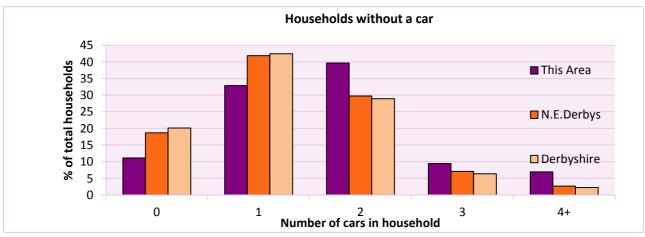


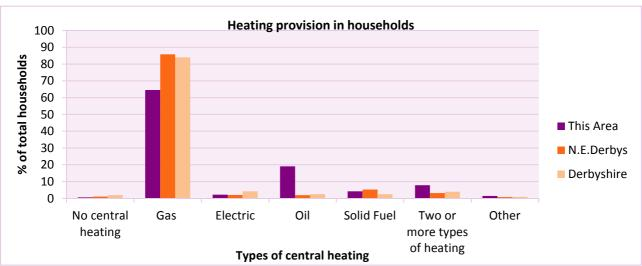
## **Barlow and Holmesfield**

Area type and code Ward (E05003418)

Central heating provision in household	Number of	% of househol	ds with one usual	resident
	households	This Area	N.E.Derbys	Derbyshire
No central heating	5	0.6	1.1	2.0
Has Central Heating of which	832	99.4	98.9	98.0
- Gas	540	64.5	85.8	83.9
- Electric including storage heaters	19	2.3	2.0	4.2
- Oil	160	19.1	2.0	2.6
- Solid fuel (wood, coal)	35	4.2	5.2	2.5
- Other and more than one type of heating	78	9.3	3.9	4.8

Table QS415EW





For an **explanation** of the various terms used in these tables, please see the accompanying **Glossary**.

There is also a Summary profile, and there are other extension profiles covering the following topics:-Population, Economic Activity, Equalities, Health, Households and Housing.

**Profiles** in Adobe Acrobat (pdf) format can be downloaded from the Derbyshire Observatory web site, which also provides interactive maps and charts - http://observatory.derbyshire.gov.uk

Version: 2.0



