Policy & Research Division, Derbyshire County Council

Eckington North

Area type and code Ward (E05003426)

Total households

Total population resident in households	Total number of households	Total number of families in households
3,595	1,593	1,119

A family is defined as a group of people who are either a:

• married, same-sex civil partnership, or cohabiting couple, with or without child(ren)

lone parent with child(ren)

• married, same-sex civil partnership, or cohabiting couple with grandchild(ren) but with no children present from the intervening generation

• single grandparent with grandchild(ren) but no children present from the intervening generation

Average Household Size

N.E.Derbys

2.3

Children in couple families need not belong to both members of the couple.

For single or couple grandparents with grandchildren present, the children of the grandparent(s) may also be present if they are not parents or grandparents of the youngest generation present.

Household size

Household	size				
	Number of	% of total households			
Persons	households	This Area	N.E.Derbys	Derbyshire	
1	477	29.9	28.2	28.9	
2	585	36.7	38.6	37.7	
3	263	16.5	15.8	15.7	
4 or more	268	16.8	17.3	17.7	
			Table	LC4404EW	

This Area

2.3

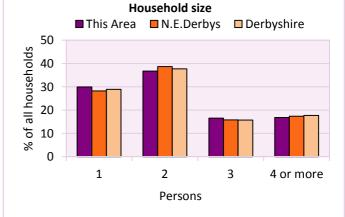


Table KS403EW

Derbyshire

2.3

Household composition

Average household size

3,595

Persons

Number of

households

1,593

Household composition	Number of	%	% of total households	
	households	This Area	N.E.Derbys	Derbyshire
One person households:	477	29.9	28.2	28.9
- Pensioner	217	13.6	14.0	13.0
- Other	260	16.3	14.2	15.9
One family households:	928	58.3	59.2	57.2
- All pensioner	156	9.8	11.4	9.6
- Married couple households	598	37.5	37.7	36.4
- Cohabiting couple households	174	10.9	10.0	11.2
Lone parent households:	141	8.9	8.7	9.5
 with at least 1 dependent child 	93	5.8	5.3	6.2
- all children non-dependent	48	3.0	3.4	3.3
Other households	47	3.0	3.9	4.4

Table KS105EW

Page



Source: Adapted from data supplied by Office for National Statistics licensed under the Open Government Licence v1.0

Eckington North

Dependent children

Households with dependent children	Number of	% of total households			
	households	This Area	N.E.Derbys	Derbyshire	
Households with dependent children: All ages	387	24.3	26.0	27.6	
Households with dependent children: Age 0-4	130	8.2	9.0	10.0	
Households with dependent children and no adult in employment	39	2.4	2.9	3.4	
Households with one person in household with long-term health problem or disability with dependent children	64	4.0	4.3	4.5	

Table KS106EW Families with dependent children % of all families Number of families This Area N.E.Derbys Derbyshire Families with 1 dependent child 194 17.3 17.2 18.5 Families with 2 or more dependent children 189 16.9 19.3 20.7 1.1 Male lone parent families 11 1.0 1.3 87 7.8 7.4 Female lone parent families 8.6

			Tabl	e LC1114EW
Families with dependent children by employment	Number of parents	% of population 16+		
status	aged 16+	This Area	N.E.Derbys	Derbyshire
Couple families with dependent children:				
- 1 adult in employment	102	3.5	4.4	4.8
- 2 adults in employment	448	15.5	15.2	15.7
- No adult in employment	20	0.7	1.2	1.2
Lone parent families with dependent children:				
- 1 adult in employment	65	2.2	2.1	2.3
- No adult in employment	33	1.1	1.1	1.3

Total dependent children	Dependent children		
	This Area	N.E.Derbys	Derbyshire
Total dependent children	639	19,016	157,571

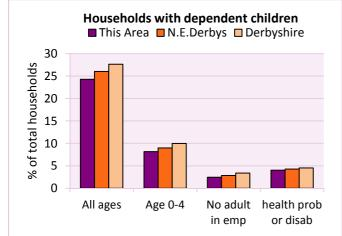
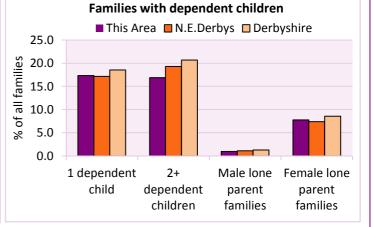


Table QS118EW

Table LC1601EW

Area type and code

Ward (E05003426)



Page 2

Source: Adapted from data supplied by Office for National Statistics licensed under the Open Government Licence v1.0

County Counci

Eckington North

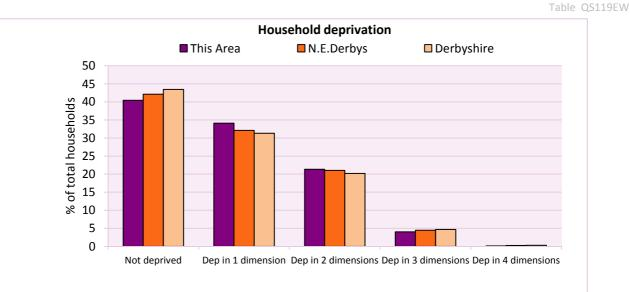
Area type and code Ward (E05003426)

Deprivation

The Census measure of deprivation uses the following four dimensions:

Employment - Where any member of the household who is not a full-time student is either unemployed or long-term sick; Education - Where no member of the household has at least a level 2 qualification, and no member of the household aged 16-18 is a full-time student; Health and disability - If any member of the household has 'bad or very bad' general health or has a long term health problem; and Housing - The household's accommodation is ether overcrowded (with an occupancy rating -1 or less), is in a shared dwelling, or has no central heating. A household is classified as being deprived in one to four of of these dimensions in any combination.

Household deprivation	Number of	%	6 of total households	
(Census classification)	households	This Area	N.E.Derbys	Derbyshire
Not deprived in any dimension	644	40.4	42.1	43.5
Deprived in one dimension	543	34.1	32.1	31.3
Deprived in 2 dimensions	340	21.3	21.0	20.2
Deprived in 3 dimensions	64	4.0	4.4	4.7
Deprived in 4 dimensions	2	0.1	0.3	0.3



Car availablity

Car availablity	Number of	%	of total households	
Number of cars or vans in household	households	This Area	N.E.Derbys	Derbyshire
0	318	20.0	18.7	20.1
1	666	41.8	41.8	42.4
2	451	28.3	29.7	28.9
3	117	7.3	7.1	6.4
4+	41	2.6	2.6	2.2
Total number of cars or vans	Number of	Average n	Average number of cars per household	
	cars/vans	This Area	N.E.Derbys	Derbyshire
	2,095	1.3	1.3	1.3
				Table KS404EW





Source: Adapted from data supplied by Office for National Statistics licensed under the Open Government Licence v1.0

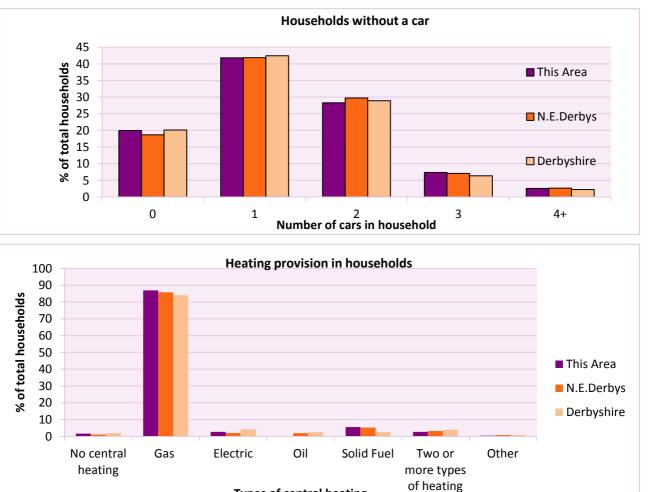
Page

Eckington North

Area type and code Ward (E05003426)

Central heating provision in household	Number of	% of households with one usual resident		
	households	This Area	N.E.Derbys	Derbyshire
No central heating	26	1.6	1.1	2.0
Has Central Heating of which	1,567	98.4	98.9	98.0
- Gas	1,384	86.9	85.8	83.9
 Electric including storage heaters 	43	2.7	2.0	4.2
- Oil	1	0.1	2.0	2.6
- Solid fuel (wood, coal)	89	5.6	5.2	2.5
- Other and more than one type of heating	50	3.1	3.9	4.8

Table QS415EW



For an **explanation** of the various terms used in these tables, please see the accompanying **Glossary**.

Types of central heating

There is also a **Summary** profile, and there are other extension profiles covering the following topics:-**Population**, **Economic Activity**, **Equalities**, **Health**, **Households and Housing**.

Profiles in Adobe Acrobat (pdf) format can be downloaded from the Derbyshire Observatory web site, which also provides interactive maps and charts - http://observatory.derbyshire.gov.uk

Version: 2.0



Source: Adapted from data supplied by Office for National Statistics licensed under the Open Government Licence v1.0

DERBYSHIRE County Council Improving life for local people