Policy & Research Division, Derbyshire County Council

Eckington South

Area type and code Ward (E05003427)

Total households

| Total population resident in households | Total number of households | Total number of families in households |
|---|----------------------------|--|
| 3,674 | 1,627 | 1,080 |

A family is defined as a group of people who are either a:

• married, same-sex civil partnership, or cohabiting couple, with or without child(ren)

lone parent with child(ren)

• married, same-sex civil partnership, or cohabiting couple with grandchild(ren) but with no children present from the intervening generation

• single grandparent with grandchild(ren) but no children present from the intervening generation

Average Household Size

N.E.Derbys

2.3

Children in couple families need not belong to both members of the couple.

For single or couple grandparents with grandchildren present, the children of the grandparent(s) may also be present if they are not parents or grandparents of the youngest generation present.

Household size

| Household | size | | | | |
|-----------|------------|-----------------------|------------|------------|--|
| | Number of | % of total households | | | |
| Persons | households | This Area | N.E.Derbys | Derbyshire | |
| 1 | 541 | 33.3 | 28.2 | 28.9 | |
| 2 | 528 | 32.5 | 38.6 | 37.7 | |
| 3 | 269 | 16.5 | 15.8 | 15.7 | |
| 4 or more | 289 | 17.8 | 17.3 | 17.7 | |
| <u>.</u> | | | Table | LC4404FW | |

This Area

2.3

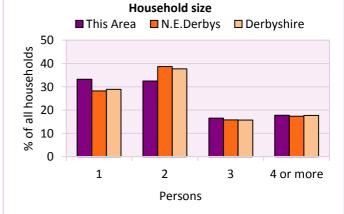


Table KS403EW

Derbyshire

2.3

Household composition

Average household size

3,674

Persons

Number of

households

1,627

| Household composition | Number of | % of total households | | |
|---|------------|-----------------------|------------|------------|
| | households | This Area | N.E.Derbys | Derbyshire |
| One person households: | 541 | 33.3 | 28.2 | 28.9 |
| - Pensioner | 257 | 15.8 | 14.0 | 13.0 |
| - Other | 284 | 17.5 | 14.2 | 15.9 |
| One family households: | 854 | 52.5 | 59.2 | 57.2 |
| - All pensioner | 163 | 10.0 | 11.4 | 9.6 |
| - Married couple households | 503 | 30.9 | 37.7 | 36.4 |
| - Cohabiting couple households | 188 | 11.6 | 10.0 | 11.2 |
| Lone parent households: | 167 | 10.3 | 8.7 | 9.5 |
| with at least 1 dependent child | 111 | 6.8 | 5.3 | 6.2 |
| - all children non-dependent | 56 | 3.4 | 3.4 | 3.3 |
| Other households | 65 | 4.0 | 3.9 | 4.4 |

Table KS105EW

Page



Source: Adapted from data supplied by Office for National Statistics licensed under the Open Government Licence v1.0

Enquiries: (01629) 538256 or email: research@derbyshire.gov.uk

Eckington South

Dependent children

| Households with dependent children | Number of | % of total households | | |
|--|------------|-----------------------|------------|------------|
| | households | This Area | N.E.Derbys | Derbyshire |
| Households with dependent children: All ages | 447 | 27.5 | 26.0 | 27.6 |
| Households with dependent children: Age 0-4 | 136 | 8.4 | 9.0 | 10.0 |
| Households with dependent children and no adult in employment | 74 | 4.5 | 2.9 | 3.4 |
| Households with one person in household with long-term health problem or disability with dependent children | 72 | 4.4 | 4.3 | 4.5 |

Table KS106EW Families with dependent children % of all families Number of families This Area N.E.Derbys Derbyshire Families with 1 dependent child 212 19.6 17.2 18.5 Families with 2 or more dependent children 233 21.6 19.3 20.7 10 0.9 1.1 Male lone parent families 1.3 7.4 Female lone parent families 113 10.5 8.6

| | | | Tabl | e LC1114EW |
|--|-------------------|---------------------|------------|--------------|
| Families with dependent children by employment | Number of parents | % of population 16+ | | |
| status | aged 16+ | This Area | N.E.Derbys | Derbyshire |
| Couple families with dependent children: | | | | |
| - 1 adult in employment | 136 | 4.5 | 4.4 | 4.8 |
| - 2 adults in employment | 446 | 14.6 | 15.2 | 15.7 |
| - No adult in employment | 62 | 2.0 | 1.2 | 1.2 |
| Lone parent families with dependent children: | | | | |
| - 1 adult in employment | 78 | 2.6 | 2.1 | 2.3 |
| - No adult in employment | 45 | 1.5 | 1.1 | 1.3 |
| | | | Tak | ole LC1601EW |

| Total dependent children | Dependent children | | |
|--------------------------|--------------------|------------|------------|
| | This Area | N.E.Derbys | Derbyshire |
| Total dependent children | 767 | 19,016 | 157,571 |

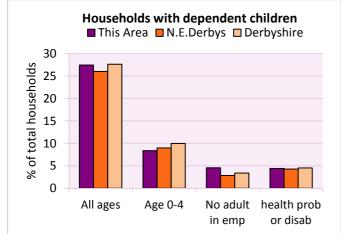
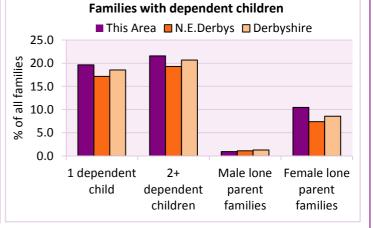


Table QS118EW

Area type and code

Ward (E05003427)



Page 2

Source: Adapted from data supplied by Office for National Statistics licensed under the Open Government Licence v1.0

DERBYSHIRE County Council Improving life for local people

Enquiries: (01629) 538256 or email: research@derbyshire.gov.uk

Eckington South

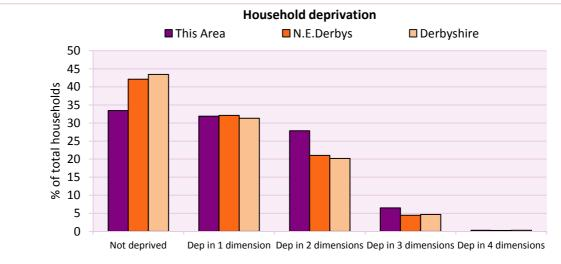
Area type and code Ward (E05003427)

Deprivation

The Census measure of deprivation uses the following four dimensions:

Employment - Where any member of the household who is not a full-time student is either unemployed or long-term sick; **Education** - Where no member of the household has at least a level 2 qualification, and no member of the household aged 16-18 is a full-time student; **Health and disability** - If any member of the household has 'bad or very bad' general health or has a long term health problem; and **Housing** - The household's accommodation is ether overcrowded (with an occupancy rating -1 or less), is in a shared dwelling, or has no central heating. A household is classified as being deprived in one to four of of these dimensions in any combination.

| Household deprivation | Number of | % | 6 of total households | |
|-------------------------------|------------|-----------|-----------------------|------------|
| (Census classification) | households | This Area | N.E.Derbys | Derbyshire |
| Not deprived in any dimension | 544 | 33.4 | 42.1 | 43.5 |
| Deprived in one dimension | 519 | 31.9 | 32.1 | 31.3 |
| Deprived in 2 dimensions | 453 | 27.8 | 21.0 | 20.2 |
| Deprived in 3 dimensions | 106 | 6.5 | 4.4 | 4.7 |
| Deprived in 4 dimensions | 5 | 0.3 | 0.3 | 0.3 |



Car availablity

| Car availablity | Number of | % of | total households | |
|-------------------------------------|------------|--------------------------------------|------------------|------------|
| Number of cars or vans in household | households | This Area | N.E.Derbys | Derbyshire |
| 0 | 439 | 27.0 | 18.7 | 20.1 |
| 1 | 702 | 43.1 | 41.8 | 42.4 |
| 2 | 366 | 22.5 | 29.7 | 28.9 |
| 3 | 89 | 5.5 | 7.1 | 6.4 |
| 4+ | 31 | 1.9 | 2.6 | 2.2 |
| Total number of cars or vans | Number of | Average number of cars per household | | sehold |
| | cars/vans | This Area | N.E.Derbys | Derbyshire |
| | 1,832 | 1.1 | 1.3 | 1.3 |



Source: Adapted from data supplied by Office for National Statistics licensed under the Open Government Licence v1.0

Table KS404EW

Page

Enquiries: (01629) 538256 or email: research@derbyshire.gov.uk

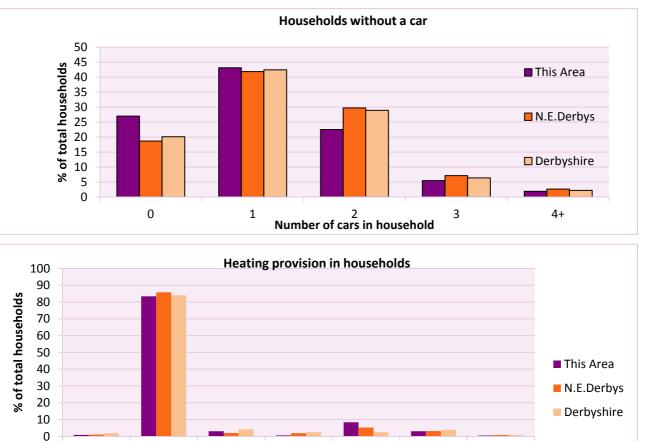
Table QS119EW

Eckington South

Area type and code Ward (E05003427)

| Central heating provision in household | Number of | % of households with one usual resident | | |
|--|------------|---|------------|------------|
| | households | This Area | N.E.Derbys | Derbyshire |
| No central heating | 15 | 0.9 | 1.1 | 2.0 |
| Has Central Heating of which | 1,612 | 99.1 | 98.9 | 98.0 |
| - Gas | 1,356 | 83.3 | 85.8 | 83.9 |
| Electric including storage heaters | 50 | 3.1 | 2.0 | 4.2 |
| - Oil | 10 | 0.6 | 2.0 | 2.6 |
| - Solid fuel (wood, coal) | 137 | 8.4 | 5.2 | 2.5 |
| - Other and more than one type of heating | 59 | 3.6 | 3.9 | 4.8 |

Table QS415EW



For an **explanation** of the various terms used in these tables, please see the accompanying **Glossary**.

Oil

Types of central heating

Electric

There is also a **Summary** profile, and there are other extension profiles covering the following topics:-**Population**, **Economic Activity**, **Equalities**, **Health**, **Households and Housing**.

Profiles in Adobe Acrobat (pdf) format can be downloaded from the Derbyshire Observatory web site, which also provides interactive maps and charts - http://observatory.derbyshire.gov.uk

Solid Fuel

Version: 2.0

Other

Two or

more types of heating



No central

heating

Gas

Source: Adapted from data supplied by Office for National Statistics licensed under the Open Government Licence v1.0 DERBYSHIRE County Council Improving life for local people

Enquiries: (01629) 538256 or email: research@derbyshire.gov.uk