

Policy & Research Division, Derbyshire County Council

Ridgeway and Marsh Lane

Area type and code Ward (E05003436)

Total households

Total population resident in households	Total number of households	Total number of families in households
1,750	757	547

A family is defined as a group of people who are either a:

- married, same-sex civil partnership, or cohabiting couple, with or without child(ren)
- lone parent with child(ren)
- married, same-sex civil partnership, or cohabiting couple with grandchild(ren) but with no children present from the intervening generation
- single grandparent with grandchild(ren) but no children present from the intervening generation

Children in couple families need not belong to both members of the couple.

For single or couple grandparents with grandchildren present, the children of the grandparent(s) may also be present if they are not parents or grandparents of the youngest generation present.

Household size

Household	l size				
	Number of % of total households				
Persons	households	This Area	N.E.Derbys	Derbyshire	
1	205	27.1	28.2	28.9	
2	305	40.3	38.6	37.7	
3	100	13.2	15.8	15.7	
4 or more	147	19.4	17.3	17.7	

Average ho	Average household size								
	Number of	Average Household Size							
Persons	households	This Area	N.E.Derbys	Derbyshire					
1,750	757	2.3	2.3	2.3					

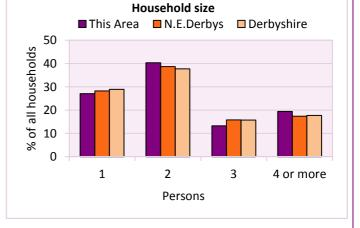


Table KS403EW

Household composition

Household composition	Number of	9	6 of total households	
	households	This Area	N.E.Derbys	Derbyshire
One person households:	205	27.1	28.2	28.9
- Pensioner	106	14.0	14.0	13.0
- Other	99	13.1	14.2	15.9
One family households:	468	61.8	59.2	57.2
- All pensioner	95	12.5	11.4	9.6
- Married couple households	315	41.6	37.7	36.4
- Cohabiting couple households	58	7.7	10.0	11.2
Lone parent households:	48	6.3	8.7	9.5
- with at least 1 dependent child	23	3.0	5.3	6.2
- all children non-dependent	25	3.3	3.4	3.3
Other households	36	4.8	3.9	4.4

Table KS105EW



Ridgeway and Marsh Lane

Area type and code Ward (E05003436)

Dependent children

Households with dependent children	Number of	% of total households		
	households	This Area	N.E.Derbys	Derbyshire
Households with dependent children: All ages	184	24.3	26.0	27.6
Households with dependent children: Age 0-4	54	7.1	9.0	10.0
Households with dependent children and no adult in employment	10	1.3	2.9	3.4
Households with one person in household with long-term health problem or disability with dependent children	24	3.2	4.3	4.5

Table KS106EW

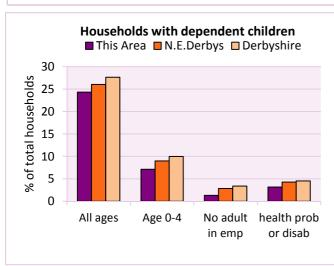
Families with dependent children	Number of families	% of all families		
	Number of families	This Area	N.E.Derbys	Derbyshire
Families with 1 dependent child	78	14.3	17.2	18.5
Families with 2 or more dependent children	107	19.6	19.3	20.7
Male lone parent families	5	0.9	1.1	1.3
Female lone parent families	27	4.9	7.4	8.6

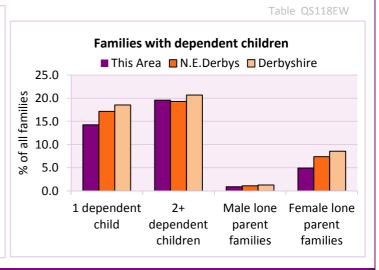
Table LC1114EW

Families with dependent children by employment	Number of parents	% of	% of population 16+	
status	aged 16+	This Area	N.E.Derbys	Derbyshire
Couple families with dependent children:				
- 1 adult in employment	72	3.4	4.4	4.8
- 2 adults in employment	230	10.7	15.2	15.7
- No adult in employment	4	0.2	1.2	1.2
Lone parent families with dependent children:				
- 1 adult in employment	23	1.1	2.1	2.3
- No adult in employment	9	0.4	1.1	1.3

Table LC1601EW

Total dependent children	Dependent children		
	This Area	N.E.Derbys	Derbyshire
Total dependent children	315	19,016	157,571





DERBYSHIRE County Council Improving life for local people

Ridgeway and Marsh Lane

Area type and code Ward (E05003436)

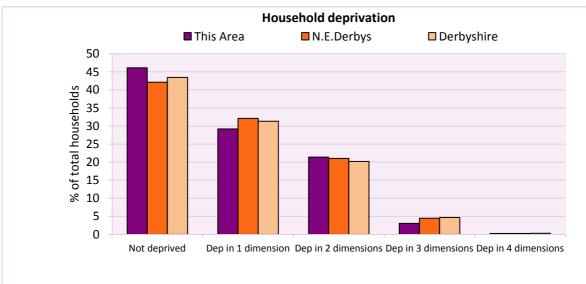
Deprivation

The Census measure of deprivation uses the following four dimensions:

Employment - Where any member of the household who is not a full-time student is either unemployed or long-term sick; **Education** - Where no member of the household has at least a level 2 qualification, and no member of the household aged 16-18 is a full-time student; **Health and disability** - If any member of the household has 'bad or very bad' general health or has a long term health problem; and **Housing** - The household's accommodation is ether overcrowded (with an occupancy rating -1 or less), is in a shared dwelling, or has no central heating. A household is classified as being deprived in one to four of of these dimensions in any combination.

Household deprivation	Number of	9/		
(Census classification)	households	This Area	N.E.Derbys	Derbyshire
Not deprived in any dimension	349	46.1	42.1	43.5
Deprived in one dimension	221	29.2	32.1	31.3
Deprived in 2 dimensions	162	21.4	21.0	20.2
Deprived in 3 dimensions	23	3.0	4.4	4.7
Deprived in 4 dimensions	2	0.3	0.3	0.3

Table QS119EW



Car availablity

Car availablity	Number of	% o	f total households	
Number of cars or vans in household	households	This Area	N.E.Derbys	Derbyshire
0	100	13.2	18.7	20.1
1	279	36.9	41.8	42.4
2	248	32.8	29.7	28.9
3	84	11.1	7.1	6.4
4+	46	6.1	2.6	2.2
Total number of cars or vans	Number of	Average number of cars per household		sehold
	cars/vans	This Area	N.E.Derbys	Derbyshire
	1,230	1.6	1.3	1.3

Table KS404EW

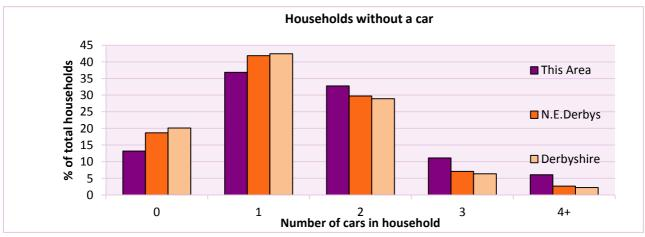


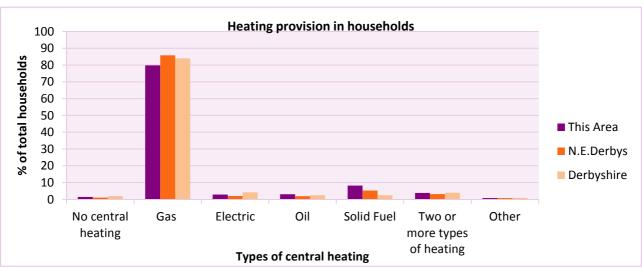
Ridgeway and Marsh Lane

Area type and code Ward (E05003436)

Central heating provision in household	Number of	% of households with one usual resident		
	households	This Area	N.E.Derbys	Derbyshire
No central heating	11	1.5	1.1	2.0
Has Central Heating of which	746	98.5	98.9	98.0
- Gas	604	79.8	85.8	83.9
- Electric including storage heaters	22	2.9	2.0	4.2
- Oil	23	3.0	2.0	2.6
- Solid fuel (wood, coal)	62	8.2	5.2	2.5
- Other and more than one type of heating	35	4.6	3.9	4.8

Table QS415EW





For an **explanation** of the various terms used in these tables, please see the accompanying **Glossary**.

There is also a Summary profile, and there are other extension profiles covering the following topics:-Population, Economic Activity, Equalities, Health, Households and Housing.

Profiles in Adobe Acrobat (pdf) format can be downloaded from the Derbyshire Observatory web site, which also provides interactive maps and charts - http://observatory.derbyshire.gov.uk

Version: 2.0



