

Policy & Research Division, Derbyshire County Council

Sutton

Area type and code Ward (E05003438)

#### Total households

Total population resident in households	Total number of households	Total number of families in households
4,048	1,811	1,241

A family is defined as a group of people who are either a:

- married, same-sex civil partnership, or cohabiting couple, with or without child(ren)
- lone parent with child(ren)
- married, same-sex civil partnership, or cohabiting couple with grandchild(ren) but with no children present from the intervening generation
- single grandparent with grandchild(ren) but no children present from the intervening generation

Children in couple families need not belong to both members of the couple.

For single or couple grandparents with grandchildren present, the children of the grandparent(s) may also be present if they are not parents or grandparents of the youngest generation present.

#### Household size

Household	l size				
	Number of % of total households				
Persons	households	This Area	N.E.Derbys	Derbyshire	
1	572	31.6	28.2	28.9	
2	653	36.1	38.6	37.7	
3	287	15.8	15.8	15.7	
4 or more	299	16.5	17.3	17.7	

Average ho	Average household size							
	Number of	f Average Household Size						
Persons	households	This Area	N.E.Derbys	Derbyshire				
4,048	1,811	2.2	2.3	2.3				

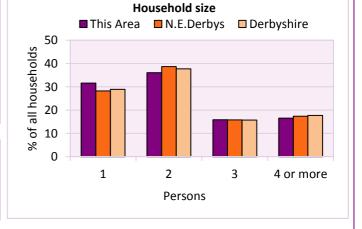


Table KS403EW

#### Household composition

Household composition	Number of	ç	% of total households	
	households	This Area	N.E.Derbys	Derbyshire
One person households:	572	31.6	28.2	28.9
- Pensioner	298	16.5	14.0	13.0
- Other	274	15.1	14.2	15.9
One family households:	1,016	56.1	59.2	57.2
- All pensioner	196	10.8	11.4	9.6
- Married couple households	645	35.6	37.7	36.4
- Cohabiting couple households	175	9.7	10.0	11.2
Lone parent households:	138	7.6	8.7	9.5
- with at least 1 dependent child	79	4.4	5.3	6.2
- all children non-dependent	59	3.3	3.4	3.3
Other households	85	4.7	3.9	4.4

Table KS105EW



## Sutton

Area type and code Ward (E05003438)

# Dependent children

Households with dependent children	Number of	% of	total households	
	households	This Area	N.E.Derbys	Derbyshire
Households with dependent children: All ages	424	23.4	26.0	27.6
Households with dependent children: Age 0-4	151	8.3	9.0	10.0
Households with dependent children and no adult in employment	49	2.7	2.9	3.4
Households with one person in household with long-term health problem or disability with dependent children	82	4.5	4.3	4.5

Table KS106EW

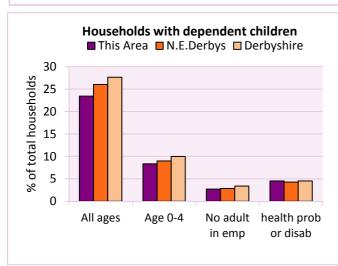
Families with dependent children	Number of families	%	of all families	
	Number of families	This Area	N.E.Derbys	Derbyshire
Families with 1 dependent child	203	16.4	17.2	18.5
Families with 2 or more dependent children	225	18.1	19.3	20.7
Male lone parent families	14	1.1	1.1	1.3
Female lone parent families	79	6.4	7.4	8.6

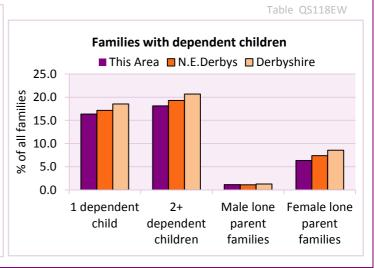
Table LC1114EW

Families with dependent children by employment	Number of parents	% o	f population 16+	
status	aged 16+	This Area	N.E.Derbys	Derbyshire
Couple families with dependent children:				
- 1 adult in employment	146	3.2	4.4	4.8
- 2 adults in employment	472	10.3	15.2	15.7
- No adult in employment	52	1.1	1.2	1.2
Lone parent families with dependent children:				
- 1 adult in employment	62	1.3	2.1	2.3
- No adult in employment	31	0.7	1.1	1.3

Table LC1601EW

Total dependent children	Dependent children		
	This Area	N.E.Derbys	Derbyshire
Total dependent children	730	19,016	157,571





Enquiries: (01629) 538256 or email: research@derbyshire.gov.uk

Sutton

Area type and code
Ward (E05003438)

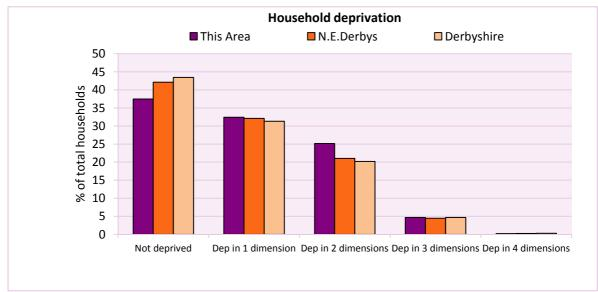
### Deprivation

The Census measure of deprivation uses the following four dimensions:

**Employment** - Where any member of the household who is not a full-time student is either unemployed or long-term sick; **Education** - Where no member of the household has at least a level 2 qualification, and no member of the household aged 16-18 is a full-time student; **Health and disability** - If any member of the household has 'bad or very bad' general health or has a long term health problem; and **Housing** - The household's accommodation is ether overcrowded (with an occupancy rating -1 or less), is in a shared dwelling, or has no central heating. A household is classified as being deprived in one to four of of these dimensions in any combination.

Household deprivation	Number of	% of total households		
(Census classification)	households	This Area	N.E.Derbys	Derbyshire
Not deprived in any dimension	679	37.5	42.1	43.5
Deprived in one dimension	587	32.4	32.1	31.3
Deprived in 2 dimensions	456	25.2	21.0	20.2
Deprived in 3 dimensions	85	4.7	4.4	4.7
Deprived in 4 dimensions	4	0.2	0.3	0.3

Table QS119EW



## Car availablity

Car availablity	Number of	%	of total households	
Number of cars or vans in household	households	This Area	N.E.Derbys	Derbyshire
0	405	22.4	18.7	20.1
1	779	43.0	41.8	42.4
2	442	24.4	29.7	28.9
3	138	7.6	7.1	6.4
4+	47	2.6	2.6	2.2
Total number of cars or vans	Number of	Average number of cars per household		ısehold
	cars/vans	This Area	N.E.Derbys	Derbyshire
	2,284	1.3	1.3	1.3

Table KS404EW

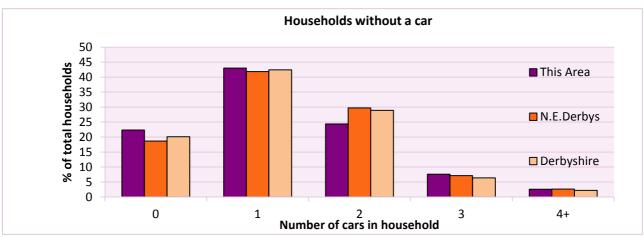


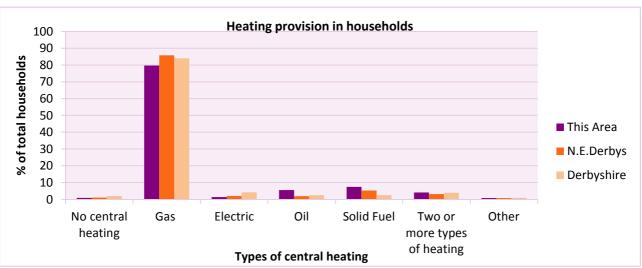
## Sutton

Area type and code Ward (E05003438)

Central heating provision in household	Number of	% of househol	ds with one usual	resident
	households	This Area	N.E.Derbys	Derbyshire
No central heating	16	0.9	1.1	2.0
Has Central Heating of which	1,795	99.1	98.9	98.0
- Gas	1,443	79.7	85.8	83.9
<ul> <li>Electric including storage heaters</li> </ul>	25	1.4	2.0	4.2
- Oil	101	5.6	2.0	2.6
- Solid fuel (wood, coal)	136	7.5	5.2	2.5
- Other and more than one type of heating	90	5.0	3.9	4.8

Table QS415EW





For an **explanation** of the various terms used in these tables, please see the accompanying **Glossary**.

There is also a Summary profile, and there are other extension profiles covering the following topics:-Population, Economic Activity, Equalities, Health, Households and Housing.

**Profiles** in Adobe Acrobat (pdf) format can be downloaded from the Derbyshire Observatory web site, which also provides interactive maps and charts - http://observatory.derbyshire.gov.uk

Version: 2.0



