

Policy & Research Division, Derbyshire County Council

Unstone

Area type and code Ward (E05003440)

Total households

Total population resident in households	Total number of households	Total number of families in households
1,876	803	576

A family is defined as a group of people who are either a:

- married, same-sex civil partnership, or cohabiting couple, with or without child(ren)
- lone parent with child(ren)
- married, same-sex civil partnership, or cohabiting couple with grandchild(ren) but with no children present from the intervening generation
- single grandparent with grandchild(ren) but no children present from the intervening generation

Children in couple families need not belong to both members of the couple.

For single or couple grandparents with grandchildren present, the children of the grandparent(s) may also be present if they are not parents or grandparents of the youngest generation present.

Household size

l size				
Number of % of total households				
households	This Area	N.E.Derbys	Derbyshire	
221	27.5	28.2	28.9	
302	37.6	38.6	37.7	
124	15.4	15.8	15.7	
156	19.4	17.3	17.7	
	households 221 302 124	Number of households % of This Area 221 27.5 302 37.6 124 15.4	Number of households % of total households This Area N.E.Derbys 221 27.5 28.2 302 37.6 38.6 124 15.4 15.8	

Average ho	ousehold size					
	Number of	f Average Household Size				
Persons	households	This Area	N.E.Derbys	Derbyshire		
1,876	803	2.3	2.3	2.3		

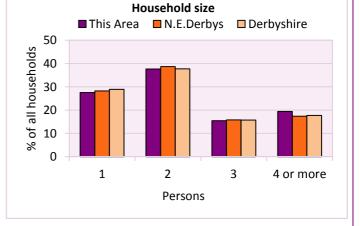


Table KS403EW

Household composition

Household composition	Number of	9	6 of total households	
	households	This Area	N.E.Derbys	Derbyshire
One person households:	221	27.5	28.2	28.9
- Pensioner	127	15.8	14.0	13.0
- Other	94	11.7	14.2	15.9
One family households:	458	57.0	59.2	57.2
- All pensioner	99	12.3	11.4	9.6
- Married couple households	281	35.0	37.7	36.4
- Cohabiting couple households	78	9.7	10.0	11.2
Lone parent households:	86	10.7	8.7	9.5
- with at least 1 dependent child	47	5.9	5.3	6.2
- all children non-dependent	39	4.9	3.4	3.3
Other households	38	4.7	3.9	4.4

Table KS105EW



Unstone

Area type and code Ward (E05003440)

Dependent children

Households with dependent children	Number of	%	of total households	3
	households	This Area	N.E.Derbys	Derbyshire
Households with dependent children: All ages	221	27.5	26.0	27.6
Households with dependent children: Age 0-4	64	8.0	9.0	10.0
Households with dependent children and no adult in employment	25	3.1	2.9	3.4
Households with one person in household with long-term health problem or disability with dependent children	29	3.6	4.3	4.5

Table KS106EW

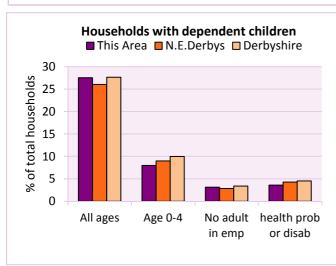
Number of families	%	of all families	
Number of families	This Area	N.E.Derbys	Derbyshire
102	17.7	17.2	18.5
119	20.7	19.3	20.7
7	1.2	1.1	1.3
50	8.7	7.4	8.6
	119 7	Number of families This Area 102 17.7 119 20.7 7 1.2	This Area N.E.Derbys 102 17.7 17.2 119 20.7 19.3 7 1.2 1.1

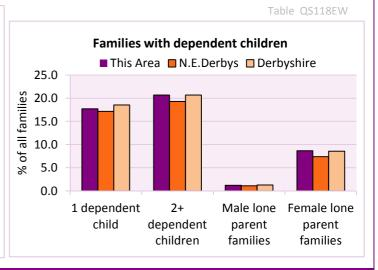
Table LC1114EW

Families with dependent children by employment	Number of parents	% o	f population 16+	
status	aged 16+	This Area	N.E.Derbys	Derbyshire
Couple families with dependent children:				
- 1 adult in employment	82	2.5	4.4	4.8
- 2 adults in employment	236	7.2	15.2	15.7
- No adult in employment	10	0.3	1.2	1.2
Lone parent families with dependent children:				
- 1 adult in employment	35	1.1	2.1	2.3
- No adult in employment	22	0.7	1.1	1.3

Table LC1601EW

Total dependent children	Dependent children		
	This Area	N.E.Derbys	Derbyshire
Total dependent children	378	19,016	157,571





DERBYSHIRE County Council Improving life for local people

Unstone

Area type and code
Ward (E05003440)

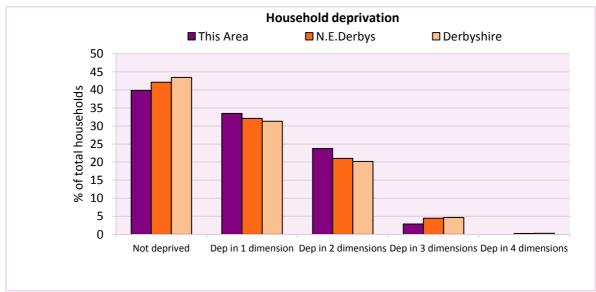
Deprivation

The Census measure of deprivation uses the following four dimensions:

Employment - Where any member of the household who is not a full-time student is either unemployed or long-term sick; **Education** - Where no member of the household has at least a level 2 qualification, and no member of the household aged 16-18 is a full-time student; **Health and disability** - If any member of the household has 'bad or very bad' general health or has a long term health problem; and **Housing** - The household's accommodation is ether overcrowded (with an occupancy rating -1 or less), is in a shared dwelling, or has no central heating. A household is classified as being deprived in one to four of of these dimensions in any combination.

Household deprivation	Number of	% of total households		
(Census classification)	households	This Area	N.E.Derbys	Derbyshire
Not deprived in any dimension	320	39.9	42.1	43.5
Deprived in one dimension	269	33.5	32.1	31.3
Deprived in 2 dimensions	191	23.8	21.0	20.2
Deprived in 3 dimensions	23	2.9	4.4	4.7
Deprived in 4 dimensions	0	0.0	0.3	0.3

Table QS119EW



Car availablity

Car availablity	Number of	%	% of total households	
Number of cars or vans in household	households	This Area	N.E.Derbys	Derbyshire
0	138	17.2	18.7	20.1
1	375	46.7	41.8	42.4
2	207	25.8	29.7	28.9
3	51	6.4	7.1	6.4
4+	32	4.0	2.6	2.2
Total number of cars or vans	Number of	Average number of cars per household		usehold
	cars/vans	This Area	N.E.Derbys	Derbyshire
	1,074	1.3	1.3	1.3

Table KS404EW

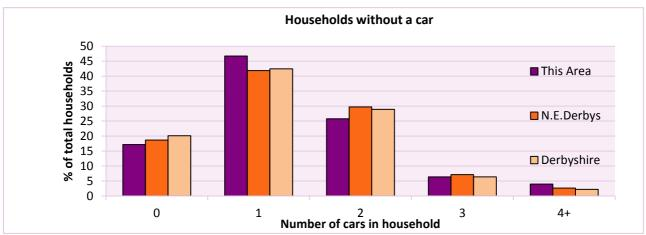


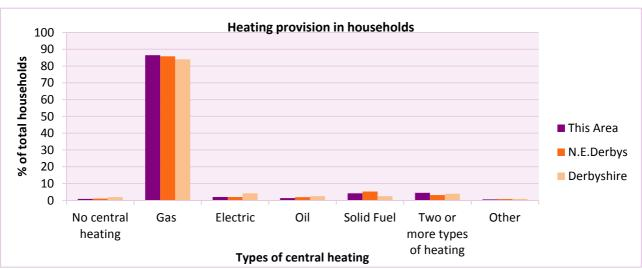
Unstone

Area type and code Ward (E05003440)

Central heating provision in household	Number of	% of househol	ds with one usual	resident
	households	This Area	N.E.Derbys	Derbyshire
No central heating	7	0.9	1.1	2.0
Has Central Heating of which	796	99.1	98.9	98.0
- Gas	694	86.4	85.8	83.9
- Electric including storage heaters	16	2.0	2.0	4.2
- Oil	11	1.4	2.0	2.6
- Solid fuel (wood, coal)	34	4.2	5.2	2.5
- Other and more than one type of heating	41	5.1	3.9	4.8

Table QS415EW





For an **explanation** of the various terms used in these tables, please see the accompanying **Glossary**.

There is also a Summary profile, and there are other extension profiles covering the following topics:-Population, Economic Activity, Equalities, Health, Households and Housing.

Profiles in Adobe Acrobat (pdf) format can be downloaded from the Derbyshire Observatory web site, which also provides interactive maps and charts - http://observatory.derbyshire.gov.uk

Version: 2.0



