

2011 Census: Housing Profile

Policy & Research Division, Derbyshire County Council

NHS Erewash

Area type and code

Clinical Commissioning Group (E38000058)

Total dwellings

Total number of dwellings 42,596

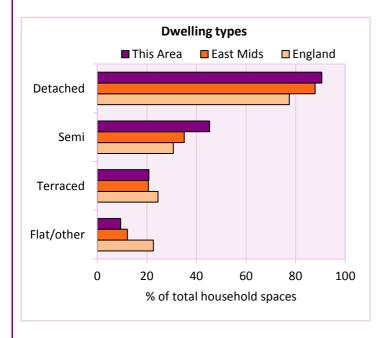
Table KS401EW

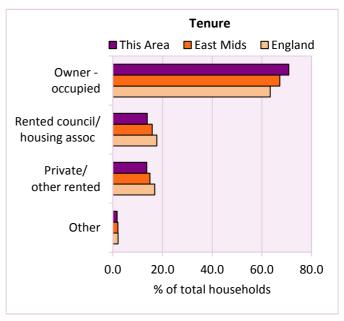
Dwelling type	Number of	% of total household spaces		
	household spaces	This Area	East Mids	England
Unshared dwellings				
House or bungalow:	38,619	90.6	87.9	77.5
- detached	10,444	24.5	32.2	22.3
- semi-detached	19,318	45.3	35.1	30.7
- terraced	8,857	20.8	20.6	24.5
Flat:	3,969	9.3	11.7	22.1
- purpose built	2,972	7.0	9.3	16.7
- part of coverted or shared house	537	1.3	1.6	4.3
- in a commercial building	460	1.1	0.9	1.1
Caravan or temporary structure	46	0.1	0.4	0.4
Shared dwellings	10	0.0	0.0	0.1

Table KS401EW

Tenure	Number of	% of total households		
	households	This Area	East Mids	England
Owner - occupied	29,047	70.8	67.2	63.3
Shared ownership	219	0.5	0.7	0.8
Rented from council/housing association	5,672	13.8	15.8	17.7
Private/other rented	5,601	13.7	14.9	16.8
Living rent free	474	1.2	1.3	1.3
All households	41,013			

Table KS402EW







2011 Census: Housing Profile

NHS Erewash

Area type and code

Clinical Commissioning Group (E38000058)

Household spaces and occupancy	Number of household	% of total household spaces		
	spaces	This Area	East Mids	England
Occupied	41,013	96.2	96.0	95.7
Unoccupied	1,621	3.8	4.0	4.3
All household spaces	42,634	100.0	100.0	100.0

Table KS401EW

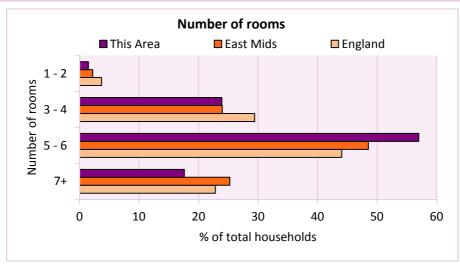
Accommodation

Households by number of rooms	Number of	% of total households		
Number of rooms	households	This Area	East Mids	England
1	81	0.2	0.4	0.8
2	524	1.3	1.8	2.9
3 to 4	9,805	23.9	24.0	29.4
5 to 6	23,379	57.0	48.5	44.1
7 to 8	5,856	14.3	18.1	16.4
9+	1,368	3.3	7.1	6.4
Average number of rooms per household		This Area	East Mids	England
Average number of rooms per household		5.3	5.6	5.4
Average number of bedrooms per household		2.7	2.8	2.7

Tables KS403EW, QS407EW and QS411EW

Overcrowding and lack of amenities	Number of	%	% of total households		
	households	This Area	East Mids	England	
Households which are:					
- overcrowded	1,685	4.1	5.5	8.7	
- without central heating	1,379	3.4	2.0	2.7	

Table KS403EW



For an **explanation** of the various terms used in these tables, please see the accompanying **Glossary**.

There is also a **Summary** profile, and there are other extension profiles covering the following topics:-**Population**, **Economic Activity**, **Equalities**, **Health**, **Households and Housing**.

Profiles in Adobe Acrobat (pdf) format can be downloaded from the Derbyshire Observatory web site, which also provides interactive maps and charts - http://observatory.derbyshire.gov.uk

Version: 2.0

