

2011 Census: Housing Profile

Policy & Research Division, Derbyshire County Council

Amber Valley

Area type and code Local Authority (E0700032)

Total dwellings

Total number of dwellings

54,933

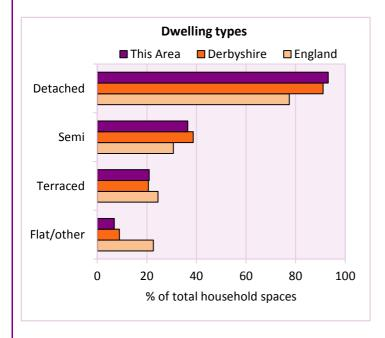
Table KS401EW

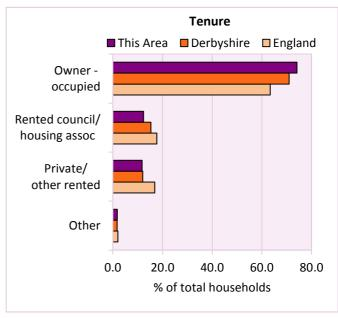
Dwelling type	Number of	% of total household spaces		
	household spaces	This Area	Derbyshire	England
Unshared dwellings				
House or bungalow:	51,193	93.2	91.1	77.5
- detached	19,669	35.8	31.8	22.3
- semi-detached	20,035	36.5	38.7	30.7
- terraced	11,489	20.9	20.6	24.5
Flat:	3,670	6.7	8.6	22.1
- purpose built	2,632	4.8	6.5	16.7
- part of coverted or shared house	518	0.9	1.2	4.3
- in a commercial building	520	0.9	0.9	1.1
Caravan or temporary structure	79	0.1	0.3	0.4
Shared dwellings	3	0.0	0.0	0.1

Table KS401EW

Tenure	Number of	% of	% of total households	
	households	This Area	Derbyshire	England
Owner - occupied	38,974	74.1	71.0	63.3
Shared ownership	216	0.4	0.4	8.0
Rented from council/housing association	6,484	12.3	15.3	17.7
Private/other rented	6,200	11.8	12.0	16.8
Living rent free	722	1.4	1.3	1.3
All households	52,596			

Table KS402EW







2011 Census: Housing Profile

Amber Valley

Area type and code Local Authority (E07000032)

Household spaces and occupancy	Number of household	% of total household spaces		
	spaces	This Area	Derbyshire	England
Occupied	52,596	95.7	95.8	95.7
Unoccupied	2,346	4.3	4.2	4.3
All household spaces	54,942	100.0	100.0	100.0

Table KS401EW

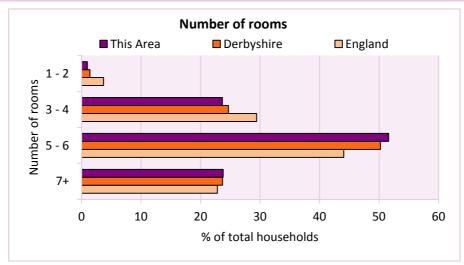
Accommodation

Households by number of rooms	Number of	% of total households		
Number of rooms	households	This Area	Derbyshire	England
1	47	0.1	0.2	0.8
2	463	0.9	1.2	2.9
3 to 4	12,439	23.7	24.7	29.4
5 to 6	27,136	51.6	50.2	44.1
7 to 8	9,215	17.5	17.5	16.4
9+	3,296	6.3	6.2	6.4
Average number of rooms per household		This Area	Derbyshire	England
Average number of rooms per household		5.6	5.6	5.4
Average number of bedrooms per household		2.8	2.8	2.7

Tables KS403EW, QS407EW and QS411EW

Overcrowding and lack of amenities	Number of	% of total households		
	households	This Area	Derbyshire	England
Households which are:				
- overcrowded	1,697	3.2	3.7	8.7
- without central heating	1,169	2.2	2.0	2.7

Table KS403EW



For an **explanation** of the various terms used in these tables, please see the accompanying **Glossary**.

There is also a **Summary** profile, and there are other extension profiles covering the following topics:-**Population**, **Economic Activity**, **Equalities**, **Health**, **Households and Housing**.

Profiles in Adobe Acrobat (pdf) format can be downloaded from the Derbyshire Observatory web site, which also provides interactive maps and charts - http://observatory.derbyshire.gov.uk

Version: 2.0

