

Policy & Research Division, Derbyshire County Council

Turnditch

Area type and code Parish (E04002695)

Population

Population change since 2001					
Change in		% change			
numbers	This Area	Amber Valley	Derbyshire		
+36	+13.6	+5.0	+4.8		

2011 Census Table KS101EW and 2001 Census Table S001

Residents	Number
Total resident population - in households	301 301
- in communal establishments	0

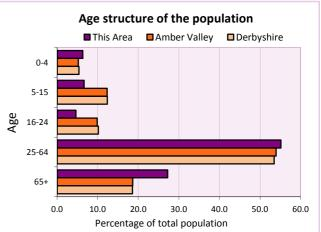
Table KS101EW

Density of populatio	n		
Area	Pe	rsons per hectar	e
(hectares)	This Area	Amber Valley	Derbyshire
292	1.0	4.6	3.0

Table KS101EW

Age structure	Number of people	% of total population This Area Amber Valley Derbyshi			
0-4 years	19	6.3	5.2	5.4	
5-15 years	20	6.6	12.3	12.4	
16-24 years	14	4.7	9.9	10.2	
25-64 years	166	55.1	54.0	53.5	
65 and over	82	27.2	18.6	18.6	

Table KS102EW



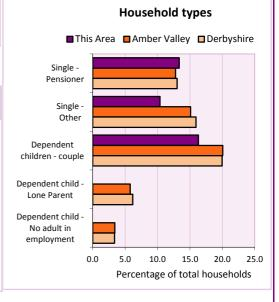
Households

Total households	Average household size (persons)		
Number	This Area Amb	er Valley	Derbyshire
135	2.23	2.33	2.31

Table KS101EW and KS403EW

Household types	% of total households				
	Number	This Area	Amber Valley	Derbyshire	
Single person households	32	23.7	27.9	28.9	
Pensioner	18	13.3	12.8	13.0	
Other	14	10.4	15.1	15.9	
Households with dependent children					
All	24	17.8	27.5	27.6	
Couple	22	16.3	20.1	19.9	
Lone parent	0	0.0	5.8	6.2	
No adult in employment	0	0.0	3.4	3.4	
One person with a long-te	erm health	problem -			
or disability	3	2.2	4.5	4.5	
				1 1/0 / 0 0 = 1 /	

Table KS105EW and KS106EW



Car/van ownership	Number of	% of total households		
	households	This Area Amb	er Valley	Derbyshire
No car or van	10	7.4	19.2	20.1

Table KS404EW



Turnditch

Area type and code
Parish (E04002695)

Accommodation

Tenure	Number of	% of t	ds	
	households	This Area A	mber Valley	Derbyshire
Owner-occupied	115	85.2	74.5	71.4
Rented from council/housing association	10	7.4	12.3	15.3
Private/other rented	8	5.9	11.8	12.0
Living rent free	2	1.5	1.4	1.3

Table KS402EW

Amenities	Number of	% of total households		
	households	This Area Amb	er Valley	Derbyshire
Overcrowded households	2	1.5	3.2	3.7
Households without central heating	4	3.0	2.2	2.0

Total household spaces 138

Table KS403EW

Table KS401EW

Type of accommodation	Number of	% of total h	nousehold s	paces
	household			
	spaces	This Area Am	ber Valley	Derbyshire
Detached	91	65.9	35.8	31.8
Semi-detached	32	23.2	36.5	38.7
Terraced	10	7.2	20.9	20.6
Flat/maisonette/apartment	5	3.6	6.7	8.6
Other	0	0.0	0.1	0.3

Table KS401EW

Marital status

Marital status	Number of	% o	% of people aged 16+			
	people	This Area	Amber Valley	Derbyshire		
Single	39	14.9	28.8	29.3		
Married	182	69.5	50.7	50.5		
Same-sex civil partnership	0	0.0	0.3	0.2		
Separated	0	0.0	2.3	2.4		
Divorced	25	9.5	10.0	9.9		
Widowed / surviving partner	16	6.1	7.8	7.7		

Table KS103EW

Health

Health	Number of	% of total population			
	people	This Area	Amber Valley	Derbyshire	
People whose day-to-day activities are limited	48	15.9	20.3	20.4	
People with 'bad' general health	11	3.7	6.0	6.2	
People providing unpaid care	37	12.3	11.9	12.1	

Table KS301EW



Turnditch

Area type and code Parish (E04002695)

Ethnicity

Ethnic group	Number of	of total population		
	people	This Area	Amber Valley	Derbyshire
White British	297	98.7	96.5	95.8
Black and Minority Ethnic (BME)	4	1.3	3.5	4.2
White Other	2	0.7	1.7	1.7
Mixed/multiple ethnic groups	1	0.3	0.8	0.9
Asian/Asian British	1	0.3	0.8	1.1
Black/African/Caribbean/Black British	0	0.0	0.2	0.4
Other ethnic group	0	0.0	0.0	0.1

Table KS201EW

Religion

Religion	Number of	% o	f total population	
	people	This Area	Amber Valley	Derbyshire
Christian	215	71.4	61.2	63.6
Buddhist	0	0.0	0.2	0.2
Hindu	0	0.0	0.1	0.2
Jewish	0	0.0	0.1	0.0
Muslim	0	0.0	0.2	0.3
Sikh	0	0.0	0.1	0.3
Other religions	3	1.0	0.5	0.4
No religion	62	20.6	30.3	28.0
Not stated	21	7.0	7.3	7.0

Table KS209EW

Migration

Country of birth by year of arrival in the UK	Number of	%	of total residents	;
	people	This Area	Amber Valley	Derbyshire
From within the UK total	290	96.3	97.0	96.7
From outside the UK total	11	3.7	3.0	3.3
of which				
- Ireland	0	0.0	0.3	0.3
- Other EU country	4	1.3	1.0	0.9
- European (Non-EU country)	0	0.0	0.1	0.1
- Other parts of the world	7	2.3	1.4	1.6

Table LC2804EW

Length of residence in the UK	Number of	% of total residents		
	people	This Area	Amber Valley	Derbyshire
Less than 2 years	0	0.0	0.2	0.3
2 years or more but less than 5 years	0	0.0	0.5	0.5
5 years or more but less than 10 years	1	0.3	0.5	0.6
10 years or more	10	3.3	1.8	2.0
Born in the UK	290	96.3	97.0	96.7

Table QS803EW



Turnditch

Area type and code Parish (E04002695)

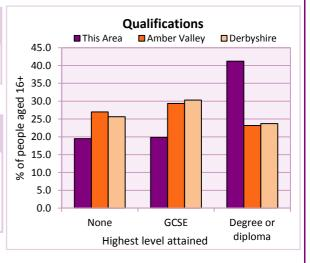
Education

Full-time	Number	% of po	pulation in age	group
students	Number	This Area	Amber Valley	Derbyshire
aged 16-17	5	83.3	84.9	86.3
aged 18-74	3	1.3	2.6	2.9

Table KS501EW

Qualifications	People	% of a	all people age	d 16+
	(aged 16+)	This Area A	Amber Valley	Derbyshire
No qualifications	51	19.5	27.0	25.7
Highest level attaine	d			
GCSE	52	19.8	29.4	30.3
Degree or diploma	108	41.2	23.2	23.7





Workforce

Economic activity		People aged 16-74							
	Th	This Area			mber Valley		Derbyshire		
	Males F	emales	All	Males	Females	All	Males	Females	All
Economically active									
- number	80	61	141	33,832	29,448	63,280	211,349	185,704	397,053
- rate (%)	67.2	53.5	60.5	75.0	64.8	69.9	74.8	65.1	69.9
All unemployed									
- number	2	0	2	2,121	1,382	3,503	13,541	8,665	22,206
- rate (%)	1.7	0.0	0.9	4.7	3.0	3.9	4.8	3.0	3.9
Economically inactive									
- number	39	53	92	11,305	15,973	27,278	71,240	99,505	170,745
- rate (%)	32.8	46.5	39.5	25.0	35.2	30.1	25.2	34.9	30.1

Table KS601EW KS602EW and KS603EW

Hours worked		% of people aged 16-74 in emplo				
	Full tin	Full time (more than 30 hrs)			time (30 hrs or le	ss)
	This Area	Amber Valley	Derbyshire	This Area	Amber Valley	Derbyshire
All	67.6	71.3	70.3	32.4	28.7	29.7
Males	88.5	87.7	86.5	11.5	12.3	13.5
Females	41.0	52.7	52.1	59.0	47.3	47.9

Table KS604EW

People travelling to work	This Area	Amber Valley	Derbyshire
- works mainly at or from home %	17.8	9.7	10.5
- by car or van %	69.1	67.6	65.6
- by public transport or taxi %	2.8	5.2	6.6
- by all other methods of travel %	10.2	17.5	17.4
Average distance travelled km	18.2	13.9	15.2

Table LC7101EW and QS702EW





Area type and code **Turnditch** Parish (E04002695)

Workforce (continued)

Industry	Number	% of people	aged 16-74 in e	mployment	
(people aged 16-74 in employment)	of workers	This Area	Amber Valley	Derbyshire	Chart category
Agriculture, forestry and fishing	6	4.3	0.7	1.0	Other
Mining, quarrying and utilities	4	2.9	1.7	1.9	Other
Manufacturing	19	13.7	18.9	14.9	Manufacturing
Construction	13	9.4	9.2	8.5	Other
Wholesale and retail	19	13.7	16.0	16.6	Services
Business services	41	29.5	22.7	25.1	Services
Public services	33	23.7	26.5	27.5	Services
Other services	4	2.9	4.4	4.5	Services

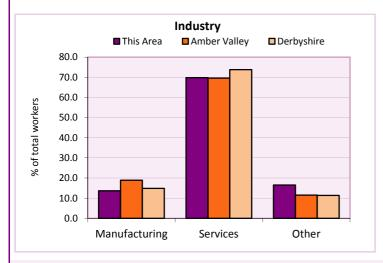
Table KS605EW

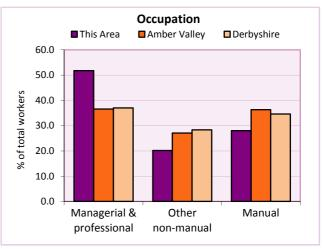
Occupation	Number	% of people ag	ed 16-74 in e	mployment
(people aged 16-74 in employment)	of workers	This Area A	mber Valley	Derbyshire
Managers, directors & senior officials	23	16.5	10.8	10.9
Professional	29	20.9	14.8	15.1
Associate professional & technical	20	14.4	11.0	11.0
Administrative & secretarial	15	10.8	10.7	10.9
Skilled trades	17	12.2	13.8	13.3
Caring, leisure & other services	7	5.0	9.0	9.6
Sales & customer service	6	4.3	7.4	7.9
Process, plant & machine operatives	5	3.6	11.0	9.6
Elementary occupations	17	12.2	11.6	11.7

egory

& professional & professional & professional manual manual manual

Table KS608EW





For an **explanation** of the various terms used in these tables, please see the accompanying **Glossary**.

Extension profiles covering the following topics in more detail will also be available: Population, Economic Activity, Equalities, Health, Households, and Housing.

Profiles in Adobe Acrobat (pdf) format can be downloaded from the Derbyshire Observatory web site, which also provides interactive maps and charts - http://observatory.derbyshire.gov.uk

Please note that figures vary across the Census Profiles as different denominators are used. 2011 Census Table reference numbers are provided beneath each individual table in the Census Profiles should you require further information.

Version: 6.31



Page