

Policy & Research Division, Derbyshire County Council

### Brassington

Area type and code Parish (E04002733)

## Population

Population change since 2001					
Change in		% change			
numbers	This Area	D. Dales	Derbyshire		
-11	-1.9	+2.4	+4.8		

2011 Census Table KS101EW and 2001 Census Table S001

Residents	Number
Total resident population - in households	573 573
- in communal establishments	0

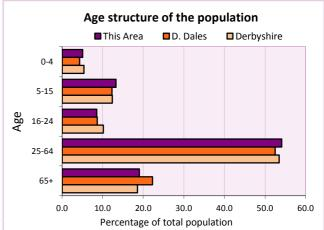
Table KS101EW

Density of population			
Area	Perso	ons per hectare	9
(hectares)	This Area	D. Dales	Derbyshire
1,703	0.3	0.9	3.0

Table KS101FW

Age	Number of	% of total population			
structure	people	This Area	D. Dales	Derbyshire	
0-4 years	29	5.1	4.3	5.4	
5-15 years	76	13.3	12.3	12.4	
16-24 years	49	8.6	8.7	10.2	
25-64 years	310	54.1	52.5	53.5	
65 and over	109	19.0	22.3	18.6	

Table KS102EW



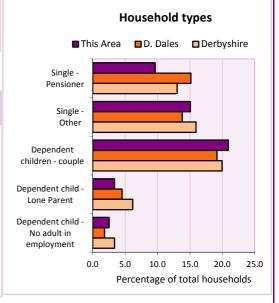
#### Households

Total households	Average hou	usehold size	(persons)
Number	This Area	D. Dales	Derbyshire
239	2.40	2.31	2.31

Table KS101EW and KS403EW

Household types		% of total households				
	Number	This Area	D. Dales	Derbyshire		
Single person household	ds 59	24.7	28.9	28.9		
Pensioner	23	9.6	15.1	13.0		
Other	36	15.1	13.8	15.9		
Households with depen						
All	62	25.9	24.9	27.6		
Couple	50	20.9	19.2	19.9		
Lone parent	8	3.3	4.5	6.2		
No adult in employme	ent 6	2.5	1.8	3.4		
One person with a lor	ng-term health	problem -				
or disability	9	3.8	3.7	4.5		
				1		

Table KS105EW and KS106EW



Car/van ownership	Number of	% of total households		
	households	This Area	D. Dales	Derbyshire
No car or van	18	7.5	14.8	20.1

Table KS404EW



## Brassington

Area type and code Parish (E04002733)

#### **Accommodation**

Tenure	Number of	% of t	ds	
	households	This Area	D. Dales	Derbyshire
Owner-occupied	187	78.2	73.2	71.4
Rented from council/housing association	18	7.5	12.2	15.3
Private/other rented	32	13.4	12.6	12.0
Living rent free	2	0.8	2.1	1.3

Table KS402EW

Amenities	Number of	% of total households		
	households	This Area	D. Dales	Derbyshire
Overcrowded households	7	2.9	3.3	3.7
Households without central heating	12	5.0	2.4	2.0

Total household spaces 283

Table KS403EW

Table KS401EW

Type of accommodation	Number of household	% of tota	paces	
	spaces	This Area	D. Dales	Derbyshire
Detached	146	51.6	40.3	31.8
Semi-detached	100	35.3	30.2	38.7
Terraced	27	9.5	19.6	20.6
Flat/maisonette/apartment	8	2.8	9.7	8.6
Other	2	0.7	0.2	0.3

Table KS401EW

#### Marital status

Marital status	Number of %		% of people aged 16+		
	people	This Area	D. Dales	Derbyshire	
Single	107	22.9	25.4	29.3	
Married	287	61.3	54.8	50.5	
Same-sex civil partnership	2	0.4	0.3	0.2	
Separated	9	1.9	2.1	2.4	
Divorced	41	8.8	9.0	9.9	
Widowed / surviving partner	22	4.7	8.4	7.7	

Table KS103EW

#### Health

Health	Number of	% of total population			
	people	This Area	D. Dales	Derbyshire	
People whose day-to-day activities are limited	89	15.5	18.5	20.4	
People with 'bad' general health	19	3.3	4.5	6.2	
People providing unpaid care	55	9.6	12.7	12.1	

Table KS301EW



## Brassington

Area type and code Parish (E04002733)

#### Ethnicity

Ethnic group	Number of	% of t	otal population	
	people	This Area	D. Dales	Derbyshire
White British	563	98.3	96.8	95.8
Black and Minority Ethnic (BME)	10	1.7	3.2	4.2
White Other	1	0.2	1.8	1.7
Mixed/multiple ethnic groups	8	1.4	0.7	0.9
Asian/Asian British	0	0.0	0.6	1.1
Black/African/Caribbean/Black British	1	0.2	0.1	0.4
Other ethnic group	0	0.0	0.0	0.1

Table KS201EW

### Religion

Religion	Number of	% of to	otal population	
	people	This Area	D. Dales	Derbyshire
Christian	415	72.4	68.7	63.6
Buddhist	1	0.2	0.2	0.2
Hindu	0	0.0	0.1	0.2
Jewish	0	0.0	0.1	0.0
Muslim	0	0.0	0.2	0.3
Sikh	0	0.0	0.0	0.3
Other religions	0	0.0	0.3	0.4
No religion	119	20.8	23.2	28.0
Not stated	38	6.6	7.2	7.0

Table KS209EW

#### Migration

Country of birth by year of arrival in the UK	Number of	% of total residents			
	people	This Area	D. Dales	Derbyshire	
From within the UK total	561	97.9	96.7	96.7	
From outside the UK total	12	2.1	3.3	3.3	
of which					
- Ireland	1	0.2	0.3	0.3	
- Other EU country	2	0.3	0.9	0.9	
- European (Non-EU country)	1	0.2	0.1	0.1	
- Other parts of the world	8	1.4	1.6	1.6	

Table LC2804EW

Length of residence in the UK	Number of	f % of total residents		
	people	This Area	D. Dales	Derbyshire
Less than 2 years	3	0.5	0.3	0.3
2 years or more but less than 5 years	1	0.2	0.4	0.5
5 years or more but less than 10 years	1	0.2	0.5	0.6
10 years or more	7	1.2	2.1	2.0
Born in the UK	561	97.9	96.7	96.7

Table QS803EW



## Brassington

Area type and code Parish (E04002733)

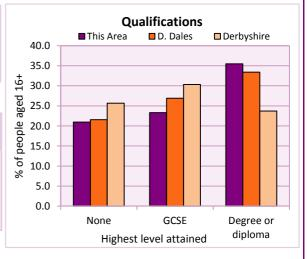
#### **Education**

Full-time	Number	% of population in age group				
students	Number	This Area	D. Dales	Derbyshire		
aged 16-17	6	66.7	88.6	86.3		
aged 18-74	9	2.2	2.4	2.9		

Table KS501EW

Qualifications	People	% of all people aged 16+				
	(aged 16+)	This Area	D. Dales	Derbyshire		
No qualifications	98	20.9	21.5	25.7		
Highest level attaine	d					
GCSE	109	23.3	26.9	30.3		
Degree or diploma	166	35.5	33.4	23.7		

Table KS501EW



#### Workforce

Economic activity		People aged 16-74							
	Th	This Area		Der	byshire Dal	es	Derbyshire		
	Males F	emales	All	Males	Females	All	Males	Females	All
Economically active									
- number	172	138	310	19,566	16,975	36,541	211,349	185,704	397,053
- rate (%)	80.0	65.7	72.9	75.1	65.5	70.3	74.8	65.1	69.9
All unemployed									
- number	10	4	14	863	531	1,394	13,541	8,665	22,206
- rate (%)	4.7	1.9	3.3	3.3	2.0	2.7	4.8	3.0	3.9
Economically inactive									
- number	43	72	115	6,492	8,945	15,437	71,240	99,505	170,745
- rate (%)	20.0	34.3	27.1	24.9	34.5	29.7	25.2	34.9	30.1

Table KS601EW KS602EW and KS603EW

Hours worked	% of people aged 16-74 in employment					
	Full time (more than 30 hrs)			Part time (30 hrs or less)		
	This Area	D. Dales	Derbyshire	This Area	D. Dales	Derbyshire
All	67.2	67.5	70.3	32.8	32.5	29.7
Males	86.4	84.7	86.5	13.6	15.3	13.5
Females	44.0	47.9	52.1	56.0	52.1	47.9

Table KS604EW

People travelling to work	This Area	D. Dales	Derbyshire
- works mainly at or from home %	37.3	18.6	10.5
- by car or van %	52.5	61.2	65.6
- by public transport or taxi %	1.7	3.5	6.6
- by all other methods of travel %	8.5	16.7	17.4
Average distance travelled km	24.4	17.6	15.2

Table LC7101EW and QS702EW





### Brassington

Area type and code Parish (E04002733)

#### Workforce (continued)

Industry	Number	% of people ag	ed 16-74 in e	mployment	
(people aged 16-74 in employment)	of workers	This Area	D. Dales	Derbyshire	Chart category
Agriculture, forestry and fishing	25	8.4	3.5	1.0	Other
Mining, quarrying and utilities	14	4.7	2.5	1.9	Other
Manufacturing	34	11.5	11.3	14.9	Manufacturing
Construction	29	9.8	8.5	8.5	Other
Wholesale and retail	37	12.5	13.8	16.6	Services
Business services	76	25.7	27.2	25.1	Services
Public services	64	21.6	27.6	27.5	Services
Other services	17	5.7	5.6	4.5	Services

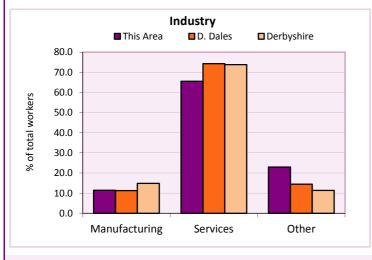
Table KS605EW

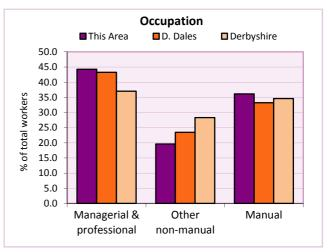
Occupation	Number	% of people ag	ed 16-74 in e	mployment
(people aged 16-74 in employment)	of workers	This Area	D. Dales	Derbyshire
Managers, directors & senior officials	39	13.2	14.0	10.9
Professional	53	17.9	19.2	15.1
Associate professional & technical	39	13.2	10.1	11.0
Administrative & secretarial	32	10.8	9.6	10.9
Skilled trades	55	18.6	15.1	13.3
Caring, leisure & other services	19	6.4	8.1	9.6
Sales & customer service	7	2.4	5.8	7.9
Process, plant & machine operatives	21	7.1	7.4	9.6
Elementary occupations	31	10.5	10.8	11.7

#### **Chart category**

Managerial & professional
Managerial & professional
Managerial & professional
Other non-manual
Manual
Other non-manual
Other non-manual
Manual
Manual

Table KS608EW





For an **explanation** of the various terms used in these tables, please see the accompanying **Glossary**.

**Extension profiles** covering the following topics in more detail will also be available: **Population**, **Economic Activity**, **Equalities**, **Health**, **Households**, and **Housing**.

**Profiles** in Adobe Acrobat (pdf) format can be downloaded from the Derbyshire Observatory web site, which also provides interactive maps and charts - http://observatory.derbyshire.gov.uk

Please note that figures vary across the Census Profiles as different denominators are used. 2011 Census Table reference numbers are provided beneath each individual table in the Census Profiles should you require further information.

Version: 6.31

