

Policy & Research Division, Derbyshire County Council

Calver

Area type and code Parish (E04002736)

Population

Population change since 2001						
Change in	% change					
numbers	This Area	D. Dales	Derbyshire			
-3	-0.4	+2.4	+4.8			

2011 Census Table KS101EW and 2001 Census Table S001

Residents	Number
Total resident population - in households	710 710
- in communal establishments	0

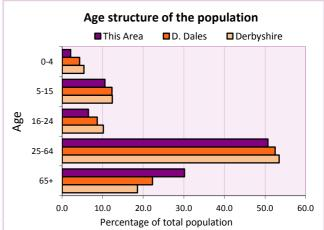
Table KS101EW

Density of population	n		
Area	Per	sons per hectar	re e
(hectares)	This Area	D. Dales	Derbyshire
351	2.0	0.9	3.0

Table KS101EW

Age	Number of	% of total population			
structure	people	This Area	D. Dales	Derbyshire	
0-4 years	15	2.1	4.3	5.4	
5-15 years	75	10.6	12.3	12.4	
16-24 years	46	6.5	8.7	10.2	
25-64 years	360	50.7	52.5	53.5	
65 and over	214	30.1	22.3	18.6	

Table KS102EW



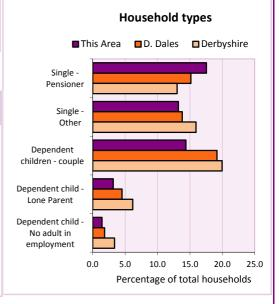
Households

Total households	Average hou	usehold size	(persons)
Number	This Area	D. Dales	Derbyshire
348	2.04	2.31	2.31

Table KS101EW and KS403EW

Household types		% of total households				
	Number	This Area	D. Dales	Derbyshire		
Single person households	107	30.7	28.9	28.9		
Pensioner	61	17.5	15.1	13.0		
Other	46	13.2	13.8	15.9		
Households with dependen	t children					
All	62	17.8	24.9	27.6		
Couple	50	14.4	19.2	19.9		
Lone parent	11	3.2	4.5	6.2		
No adult in employment	5	1.4	1.8	3.4		
One person with a long-term health problem -						
or disability	8	2.3	3.7	4.5		

Table KS105EW and KS106EW



Car/van ownership	Number of	% of total households		
	households	This Area	D. Dales	Derbyshire
No car or van	36	10.3	14.8	20.1

Table KS404EW



Calver

Area type and code Parish (E04002736)

Accommodation

Tenure	Number of	% of to	ds	
	households	This Area	D. Dales	Derbyshire
Owner-occupied	276	79.3	73.2	71.4
Rented from council/housing association	40	11.5	12.2	15.3
Private/other rented	31	8.9	12.6	12.0
Living rent free	1	0.3	2.1	1.3

Table KS402EW

Amenities	Number of	% of total households		
	households	This Area	D. Dales	Derbyshire
Overcrowded households	3	0.9	3.3	3.7
Households without central heating	2	0.6	2.4	2.0

Total household spaces 370

Table KS403EW

Table KS401EW

Type of accommodation	Number of	% of tota	l household s	paces
	household			
	spaces	This Area	D. Dales	Derbyshire
Detached	164	44.3	40.3	31.8
Semi-detached	96	25.9	30.2	38.7
Terraced	72	19.5	19.6	20.6
Flat/maisonette/apartment	38	10.3	9.7	8.6
Other	0	0.0	0.2	0.3

Table KS401EW

Marital status

Marital status	Number of	% of people aged 16+			
	people	This Area	D. Dales	Derbyshire	
Single	96	15.5	25.4	29.3	
Married	380	61.3	54.8	50.5	
Same-sex civil partnership	4	0.6	0.3	0.2	
Separated	12	1.9	2.1	2.4	
Divorced	72	11.6	9.0	9.9	
Widowed / surviving partner	56	9.0	8.4	7.7	

Table KS103EW

Health

Health	Number of	% of total population		
	people	This Area	D. Dales	Derbyshire
People whose day-to-day activities are limited	147	20.7	18.5	20.4
People with 'bad' general health	30	4.2	4.5	6.2
People providing unpaid care	120	16.9	12.7	12.1

Table KS301EW



Calver

Area type and code Parish (E04002736)

Ethnicity

Ethnic group	Number of	%	of total population	า
	people	This Area	D. Dales	Derbyshire
White British	691	97.3	96.8	95.8
Black and Minority Ethnic (BME)	19	2.7	3.2	4.2
White Other	5	0.7	1.8	1.7
Mixed/multiple ethnic groups	6	0.8	0.7	0.9
Asian/Asian British	7	1.0	0.6	1.1
Black/African/Caribbean/Black British	0	0.0	0.1	0.4
Other ethnic group	1	0.1	0.0	0.1

Table KS201EW

Religion

Religion	Number of	% of total population			
	people	This Area	D. Dales	Derbyshire	
Christian	477	67.2	68.7	63.6	
Buddhist	6	0.8	0.2	0.2	
Hindu	0	0.0	0.1	0.2	
Jewish	0	0.0	0.1	0.0	
Muslim	1	0.1	0.2	0.3	
Sikh	0	0.0	0.0	0.3	
Other religions	0	0.0	0.3	0.4	
No religion	165	23.2	23.2	28.0	
Not stated	61	8.6	7.2	7.0	

Table KS209EW

Migration

Country of birth by year of arrival in the UK	Number of	% of	total residents	
	people	This Area	D. Dales	Derbyshire
From within the UK total	691	97.3	96.7	96.7
From outside the UK total	19	2.7	3.3	3.3
of which				
- Ireland	1	0.1	0.3	0.3
- Other EU country	4	0.6	0.9	0.9
- European (Non-EU country)	2	0.3	0.1	0.1
- Other parts of the world	12	1.7	1.6	1.6

Table LC2804EW

Length of residence in the UK	Number of	per of % of total residents		
	people	This Area	D. Dales	Derbyshire
Less than 2 years	3	0.4	0.3	0.3
2 years or more but less than 5 years	0	0.0	0.4	0.5
5 years or more but less than 10 years	3	0.4	0.5	0.6
10 years or more	13	1.8	2.1	2.0
Born in the UK	691	97.3	96.7	96.7

Table QS803EW



Calver

Area type and code Parish (E04002736)

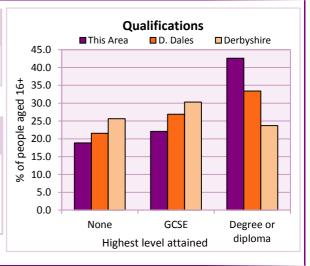
Education

Full-time	Number	% of population in age group			
students	Nullibel	This Area	D. Dales	Derbyshire	
aged 16-17	13	100.0	88.6	86.3	
aged 18-74	14	2.8	2.4	2.9	

Table KS501EW

Qualifications	People	% of all people aged 16+					
	(aged 16+)	This Area	D. Dales	Derbyshire			
No qualifications	117	18.9	21.5	25.7			
Highest level attained							
GCSE	137	22.1	26.9	30.3			
Degree or diploma	264	42.6	33.4	23.7			

Table KS501EW



Workforce

Economic activity		People aged 16-74							
	TI	This Area Derbyshire Dales			es	Derbyshire			
	Males F	emales	All	Males	Females	All	Males	Females	All
Economically active									
- number	183	159	342	19,566	16,975	36,541	211,349	185,704	397,053
- rate (%)	72.9	59.8	66.2	75.1	65.5	70.3	74.8	65.1	69.9
All unemployed									
- number	5	7	12	863	531	1,394	13,541	8,665	22,206
- rate (%)	2.0	2.6	2.3	3.3	2.0	2.7	4.8	3.0	3.9
Economically inactive									
- number	68	107	175	6,492	8,945	15,437	71,240	99,505	170,745
- rate (%)	27.1	40.2	33.8	24.9	34.5	29.7	25.2	34.9	30.1

Table KS601EW KS602EW and KS603EW

Hours worked		% of people aged 16-74 in employment					
	Full time	Full time (more than 30 hrs)			ne (30 hrs or les	ss)	
	This Area	D. Dales	Derbyshire	This Area	D. Dales	Derbyshire	
All	65.7	67.5	70.3	34.3	32.5	29.7	
Males	79.8	84.7	86.5	20.2	15.3	13.5	
Females	49.0	47.9	52.1	51.0	52.1	47.9	

Table KS604EW

People travelling to work	This Area	D. Dales	Derbyshire
- works mainly at or from home %	35.1	18.6	10.5
- by car or van %	57.5	61.2	65.6
- by public transport or taxi %	1.1	3.5	6.6
- by all other methods of travel %	6.3	16.7	17.4
Average distance travelled km	21.4	17.6	15.2

Table LC7101EW and QS702EW





Calver

Area type and code Parish (E04002736)

Workforce (continued)

Industry	Number	% of people age	ed 16-74 in e	mployment	
(people aged 16-74 in employment)	of workers	This Area	D. Dales	Derbyshire	Chart category
Agriculture, forestry and fishing	6	1.8	3.5	1.0	Other
Mining, quarrying and utilities	5	1.5	2.5	1.9	Other
Manufacturing	29	8.8	11.3	14.9	Manufacturing
Construction	16	4.9	8.5	8.5	Other
Wholesale and retail	43	13.1	13.8	16.6	Services
Business services	108	32.8	27.2	25.1	Services
Public services	109	33.1	27.6	27.5	Services
Other services	13	4.0	5.6	4.5	Services

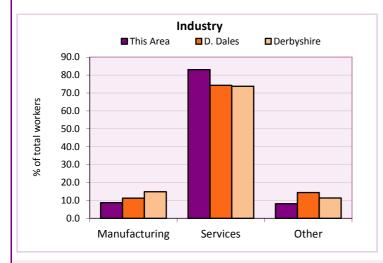
Table KS605EW

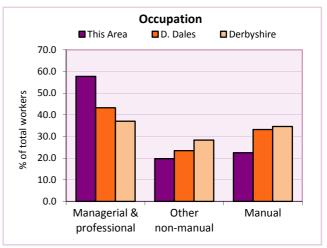
Occupation	Number	% of people a	=	
(people aged 16-74 in employment)	of workers	This Area	D. Dales	Derbyshire
Managers, directors & senior officials	58	17.6	14.0	10.9
Professional	94	28.6	19.2	15.1
Associate professional & technical	38	11.6	10.1	11.0
Administrative & secretarial	27	8.2	9.6	10.9
Skilled trades	28	8.5	15.1	13.3
Caring, leisure & other services	25	7.6	8.1	9.6
Sales & customer service	13	4.0	5.8	7.9
Process, plant & machine operatives	17	5.2	7.4	9.6
Elementary occupations	29	8.8	10.8	11.7

Chart category

Managerial & professional
Managerial & professional
Managerial & professional
Other non-manual
Manual
Other non-manual
Other non-manual
Manual
Manual

Table KS608EW





For an **explanation** of the various terms used in these tables, please see the accompanying **Glossary**.

Extension profiles covering the following topics in more detail will also be available: **Population**, **Economic Activity**, **Equalities**, **Health**, **Households**, **and Housing**.

Profiles in Adobe Acrobat (pdf) format can be downloaded from the Derbyshire Observatory web site, which also provides interactive maps and charts - http://observatory.derbyshire.gov.uk

Please note that figures vary across the Census Profiles as different denominators are used. 2011 Census Table reference numbers are provided beneath each individual table in the Census Profiles should you require further information.

Version: 6.31

