

Policy & Research Division, Derbyshire County Council

## Cubley

Area type and code Parish (E04002742)

## Population

Population change since 2001						
Change in		% change				
numbers	This Area	D. Dales	Derbyshire			
-8	-3.3	+2.4	+4.8			

2011 Census Table KS101EW and 2001 Census Table S001

Residents	Number
Total resident population - in households	232 232
- in communal establishments	0

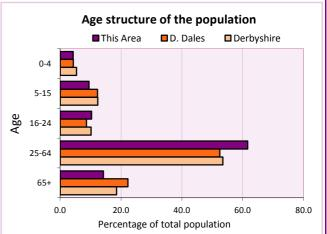
Table KS101EW

Density of populatio	n		
Area	Per	rsons per hectar	re
(hectares)	This Area	D. Dales	Derbyshire
963	0.2	0.9	3.0

Table KS101EW

Age	Number of	% of total population			
structure	people	This Area	D. Dales	Derbyshire	
0-4 years	10	4.3	4.3	5.4	
5-15 years	22	9.5	12.3	12.4	
16-24 years	24	10.3	8.7	10.2	
25-64 years	143	61.6	52.5	53.5	
65 and over	33	14.2	22.3	18.6	

Table KS102EW



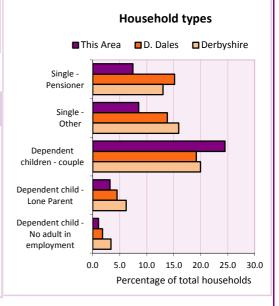
#### Households

Total households	Average hou	sehold size	(persons)
Number	This Area	D. Dales	Derbyshire
94	2.47	2.31	2.31

Table KS101EW and KS403EW

Household types		% of total households			
	Number	This Area	D. Dales	Derbyshire	
Single person households	15	16.0	28.9	28.9	
Pensioner	7	7.4	15.1	13.0	
Other	8	8.5	13.8	15.9	
Households with dependen					
All	27	28.7	24.9	27.6	
Couple	23	24.5	19.2	19.9	
Lone parent	3	3.2	4.5	6.2	
No adult in employment	1	1.1	1.8	3.4	
One person with a long-term health problem -					
or disability	6	6.4	3.7	4.5	





Car/van ownership	Number of	% of total households		
	households	This Area	D. Dales	Derbyshire
No car or van	3	3.2	14.8	20.1

Table KS404EW



Cubley

Area type and code Parish (E04002742)

### Accommodation

Tenure	Number of	% of total households		ds
	households	This Area	D. Dales	Derbyshire
Owner-occupied	63	67.0	73.2	71.4
Rented from council/housing association	6	6.4	12.2	15.3
Private/other rented	22	23.4	12.6	12.0
Living rent free	3	3.2	2.1	1.3

Table KS402EW

Amenities	Number of	% of total households		
	households	This Area	D. Dales	Derbyshire
Overcrowded households	2	2.1	3.3	3.7
Households without central heating	4	4.3	2.4	2.0

Total household spaces 102

Table KS403EW

Table KS401EW

Type of accommodation	Number of household	70 of total flousefiold spaces		paces
	spaces	This Area	D. Dales	Derbyshire
Detached	60	58.8	40.3	31.8
Semi-detached	34	33.3	30.2	38.7
Terraced	5	4.9	19.6	20.6
Flat/maisonette/apartment	3	2.9	9.7	8.6
Other	0	0.0	0.2	0.3

Table KS401EW

#### Marital status

Marital status	Number of	% of p	% of people aged 16+		
	people	This Area	D. Dales	Derbyshire	
Single	46	23.0	25.4	29.3	
Married	128	64.0	54.8	50.5	
Same-sex civil partnership	0	0.0	0.3	0.2	
Separated	2	1.0	2.1	2.4	
Divorced	16	8.0	9.0	9.9	
Widowed / surviving partner	8	4.0	8.4	7.7	

Table KS103EW

#### Health

Health	Number of	% of total population		
	people	This Area	D. Dales	Derbyshire
People whose day-to-day activities are limited	32	13.8	18.5	20.4
People with 'bad' general health	6	2.6	4.5	6.2
People providing unpaid care	34	14.7	12.7	12.1

Table KS301EW



## Cubley

Area type and code Parish (E04002742)

### Ethnicity

Ethnic group	Number of	% of t	otal population	
	people	This Area	D. Dales	Derbyshire
White British	230	99.1	96.8	95.8
Black and Minority Ethnic (BME)	2	0.9	3.2	4.2
White Other	0	0.0	1.8	1.7
Mixed/multiple ethnic groups	0	0.0	0.7	0.9
Asian/Asian British	1	0.4	0.6	1.1
Black/African/Caribbean/Black British	1	0.4	0.1	0.4
Other ethnic group	0	0.0	0.0	0.1

Table KS201EW

### Religion

Religion	Number of	% of total population			
	people	This Area	D. Dales	Derbyshire	
Christian	143	61.6	68.7	63.6	
Buddhist	0	0.0	0.2	0.2	
Hindu	0	0.0	0.1	0.2	
Jewish	0	0.0	0.1	0.0	
Muslim	2	0.9	0.2	0.3	
Sikh	1	0.4	0.0	0.3	
Other religions	1	0.4	0.3	0.4	
No religion	61	26.3	23.2	28.0	
Not stated	24	10.3	7.2	7.0	

Table KS209EW

### Migration

Country of birth by year of arrival in the UK	Number of	% of total residents			
	people	This Area	D. Dales	Derbyshire	
From within the UK total	228	98.3	96.7	96.7	
From outside the UK total	4	1.7	3.3	3.3	
of which					
- Ireland	0	0.0	0.3	0.3	
- Other EU country	0	0.0	0.9	0.9	
- European (Non-EU country)	0	0.0	0.1	0.1	
- Other parts of the world	4	1.7	1.6	1.6	

Table LC2804EW

Length of residence in the UK	Number of	% of		
	people	This Area	D. Dales	Derbyshire
Less than 2 years	0	0.0	0.3	0.3
2 years or more but less than 5 years	1	0.4	0.4	0.5
5 years or more but less than 10 years	1	0.4	0.5	0.6
10 years or more	2	0.9	2.1	2.0
Born in the UK	228	98.3	96.7	96.7

Table QS803EW



## Cubley

Area type and code Parish (E04002742)


#### **Education**

Full-time	Number	% of population in age group				
students	Number	This Area	D. Dales	Derbyshire		
aged 16-17	9	100.0	88.6	86.3		
aged 18-74	8	4.4	2.4	2.9		

Table KS501EW

Qualifications	People	% of all people aged 16+					
	(aged 16+)	This Area	D. Dales	Derbyshire			
No qualifications	29	14.5	21.5	25.7			
Highest level attained							
GCSE	56	28.0	26.9	30.3			
Degree or diploma	74	37.0	33.4	23.7			

Table KS501EW



### Workforce

Economic activity	People aged 16-74									
	1	This Area			Derbyshire Dales			Derbyshire		
	Males	Females	All	Males	Females	All	Males	Females	All	
Economically active										
- number	85	62	147	19,566	16,975	36,541	211,349	185,704	397,053	
- rate (%)	82.5	70.5	77.0	75.1	65.5	70.3	74.8	65.1	69.9	
All unemployed										
- number	5	0	5	863	531	1,394	13,541	8,665	22,206	
- rate (%)	4.9	0.0	2.6	3.3	2.0	2.7	4.8	3.0	3.9	
Economically inactive										
- number	18	26	44	6,492	8,945	15,437	71,240	99,505	170,745	
- rate (%)	17.5	29.5	23.0	24.9	34.5	29.7	25.2	34.9	30.1	

Table KS601EW KS602EW and KS603EW

Hours worked	% of people aged 16-74 in employment						
	Full time (more than 30 hrs)			Part time (30 hrs or less)			
	This Area	D. Dales	Derbyshire	This Area	D. Dales	Derbyshire	
All	66.7	67.5	70.3	33.3	32.5	29.7	
Males	85.0	84.7	86.5	15.0	15.3	13.5	
Females	42.6	47.9	52.1	57.4	52.1	47.9	

Table KS604EW

People travelling to work	This Area	D. Dales	Derbyshire
- works mainly at or from home %	30.1	18.6	10.5
- by car or van %	60.3	61.2	65.6
- by public transport or taxi %	1.4	3.5	6.6
- by all other methods of travel %	8.2	16.7	17.4
Average distance travelled km	21.4	17.6	15.2

Table LC7101EW and QS702EW





Cubley

Area type and code Parish (E04002742)

#### Workforce (continued)

Industry	Number	% of people ag	ed 16-74 in e	mployment	
(people aged 16-74 in employment)	of workers	This Area	D. Dales	Derbyshire	Chart category
Agriculture, forestry and fishing	12	8.5	3.5	1.0	Other
Mining, quarrying and utilities	4	2.8	2.5	1.9	Other
Manufacturing	16	11.3	11.3	14.9	Manufacturing
Construction	13	9.2	8.5	8.5	Other
Wholesale and retail	19	13.5	13.8	16.6	Services
Business services	36	25.5	27.2	25.1	Services
Public services	27	19.1	27.6	27.5	Services
Other services	14	9.9	5.6	4.5	Services

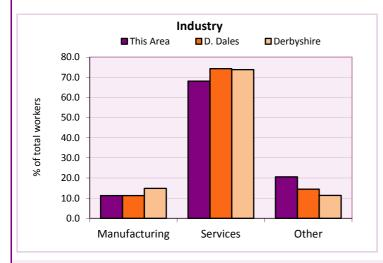
Table KS605EW

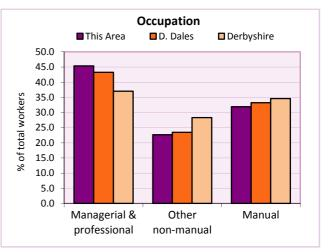
Occupation	Number	% of people a	_	
(people aged 16-74 in employment)	of workers	This Area	D. Dales	Derbyshire
Managers, directors & senior officials	22	15.6	14.0	10.9
Professional	29	20.6	19.2	15.1
Associate professional & technical	13	9.2	10.1	11.0
Administrative & secretarial	14	9.9	9.6	10.9
Skilled trades	29	20.6	15.1	13.3
Caring, leisure & other services	10	7.1	8.1	9.6
Sales & customer service	8	5.7	5.8	7.9
Process, plant & machine operatives	7	5.0	7.4	9.6
Elementary occupations	9	6.4	10.8	11.7

#### Chart category

Managerial & professional
Managerial & professional
Managerial & professional
Other non-manual
Manual
Other non-manual
Other non-manual
Manual
Manual

Table KS608EW





For an **explanation** of the various terms used in these tables, please see the accompanying **Glossary**.

**Extension profiles** covering the following topics in more detail will also be available: **Population**, **Economic Activity**, **Equalities**, **Health**, **Households**, **and Housing**.

**Profiles** in Adobe Acrobat (pdf) format can be downloaded from the Derbyshire Observatory web site, which also provides interactive maps and charts - http://observatory.derbyshire.gov.uk

Please note that figures vary across the Census Profiles as different denominators are used. 2011 Census Table reference numbers are provided beneath each individual table in the Census Profiles should you require further information.

Version: 6.31

