

Policy & Research Division, Derbyshire County Council

Parwich

Area type and code Parish (E04002799)

Population

Population change since 2001						
Change in		% change				
numbers	This Area	D. Dales	Derbyshire			
-16	-3.3	+2.4	+4.8			

2011 Census Table KS101EW and 2001 Census Table S001

Residents	
	Number
Total resident population	472
- in households	472
- in communal establishments	0

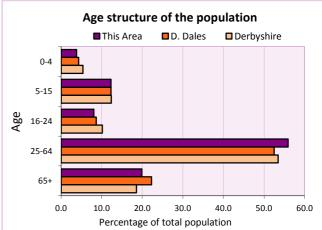
Table KS101EW

Density of populatio	n		
Area	Per	sons per hectar	re
(hectares)	This Area	D. Dales	Derbyshire
1,320	0.4	0.9	3.0

Table KS101EW

Age	Number of	% of total population			
structure	people	This Area	D. Dales	Derbyshire	
0-4 years	18	3.8	4.3	5.4	
5-15 years	58	12.3	12.3	12.4	
16-24 years	38	8.1	8.7	10.2	
25-64 years	264	55.9	52.5	53.5	
65 and over	94	19.9	22.3	18.6	

Table KS102EW



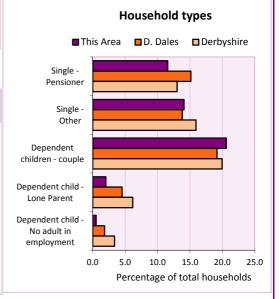
Households

Total households	Average hou	usehold size	(persons)
Number	This Area	D. Dales	Derbyshire
199	2.37	2.31	2.31

Table KS101EW and KS403EW

Household types	% of total households					
	Number	This Area	D. Dales	Derbyshire		
Single person households	51	25.6	28.9	28.9		
Pensioner	23	11.6	15.1	13.0		
Other	28	14.1	13.8	15.9		
Households with dependent children						
All	46	23.1	24.9	27.6		
Couple	41	20.6	19.2	19.9		
Lone parent	4	2.0	4.5	6.2		
No adult in employment	1	0.5	1.8	3.4		
One person with a long-term health problem -						
or disability	8	4.0	3.7	4.5		
			T-1-1- 1/C4 OF FUA	LIZCA OCEVA		

Table KS105EW and KS106EW



Car/van ownership	Number of	% of total households		
	households	This Area	D. Dales	Derbyshire
No car or van	15	7.5	14.8	20.1

Table KS404EW



Parwich

Area type and code
Parish (E04002799)

Accommodation

Tenure	Number of	% of to	ds	
	households	This Area	D. Dales	Derbyshire
Owner-occupied	150	75.4	73.2	71.4
Rented from council/housing association	20	10.1	12.2	15.3
Private/other rented	23	11.6	12.6	12.0
Living rent free	6	3.0	2.1	1.3

Table KS402EW

Amenities	Number of	% of total households		
	households	This Area	D. Dales	Derbyshire
Overcrowded households	7	3.5	3.3	3.7
Households without central heating	5	2.5	2.4	2.0

Total household spaces 230

Table KS403EW

Table KS401EW

Type of accommodation	Number of	% of tota	l household s	paces
	household			
	spaces	This Area	D. Dales	Derbyshire
Detached	108	47.0	40.3	31.8
Semi-detached	85	37.0	30.2	38.7
Terraced	18	7.8	19.6	20.6
Flat/maisonette/apartment	18	7.8	9.7	8.6
Other	1	0.4	0.2	0.3

Table KS401EW

Marital status

Marital status	Number of	% of p	eople aged 16+	
	people	This Area	D. Dales	Derbyshire
Single	91	23.0	25.4	29.3
Married	238	60.1	54.8	50.5
Same-sex civil partnership	2	0.5	0.3	0.2
Separated	5	1.3	2.1	2.4
Divorced	33	8.3	9.0	9.9
Widowed / surviving partner	27	6.8	8.4	7.7

Table KS103EW

Health

Health	Number of	% of total population		
	people	This Area	D. Dales	Derbyshire
People whose day-to-day activities are limited	78	16.5	18.5	20.4
People with 'bad' general health	24	5.1	4.5	6.2
People providing unpaid care	59	12.5	12.7	12.1

Table KS301EW



Parwich

Area type and code Parish (E04002799)

Ethnicity

Ethnic group	Number of	% (of total population	ı
	people	This Area	D. Dales	Derbyshire
White British	462	97.9	96.8	95.8
Black and Minority Ethnic (BME)	10	2.1	3.2	4.2
White Other	9	1.9	1.8	1.7
Mixed/multiple ethnic groups	1	0.2	0.7	0.9
Asian/Asian British	0	0.0	0.6	1.1
Black/African/Caribbean/Black British	0	0.0	0.1	0.4
Other ethnic group	0	0.0	0.0	0.1

Table KS201EW

Religion

Religion	Number of	% of to	otal population	
	people	This Area	D. Dales	Derbyshire
Christian	338	71.6	68.7	63.6
Buddhist	1	0.2	0.2	0.2
Hindu	0	0.0	0.1	0.2
Jewish	0	0.0	0.1	0.0
Muslim	0	0.0	0.2	0.3
Sikh	0	0.0	0.0	0.3
Other religions	4	0.8	0.3	0.4
No religion	105	22.2	23.2	28.0
Not stated	24	5.1	7.2	7.0

Table KS209EW

Migration

Country of birth by year of arrival in the UK	Number of	% of total residents			
	people	This Area	D. Dales	Derbyshire	
From within the UK total	456	96.6	96.7	96.7	
From outside the UK total	16	3.4	3.3	3.3	
of which					
- Ireland	0	0.0	0.3	0.3	
- Other EU country	8	1.7	0.9	0.9	
- European (Non-EU country)	1	0.2	0.1	0.1	
- Other parts of the world	7	1.5	1.6	1.6	

Table LC2804EW

Length of residence in the UK	Number of % of total resid			ents	
	people	This Area	D. Dales	Derbyshire	
Less than 2 years	0	0.0	0.3	0.3	
2 years or more but less than 5 years	1	0.2	0.4	0.5	
5 years or more but less than 10 years	3	0.6	0.5	0.6	
10 years or more	12	2.5	2.1	2.0	
Born in the UK	456	96.6	96.7	96.7	

Table QS803EW



Parwich

Area type and code Parish (E04002799)


Education

Full-time	Number	% of popu	lation in age	group
students	Number	This Area	D. Dales	Derbyshire
aged 16-17	7	100.0	88.6	86.3
aged 18-74	8	2.3	2.4	2.9

Table KS501EW

Qualifications	People	% of all people aged 16+						
	(aged 16+)	This Area	D. Dales	Derbyshire				
No qualifications	85	21.5	21.5	25.7				
Highest level attained								
GCSE	110	27.8	26.9	30.3				
Degree or diploma	141	35.6	33.4	23.7				





Workforce

Economic activity	People aged 16-74								
	TI	nis Area		Der	byshire Dal	es	[Derbyshire	
	Males F	emales	All	Males	Females	All	Males	Females	All
Economically active									
- number	137	119	256	19,566	16,975	36,541	211,349	185,704	397,053
- rate (%)	78.7	66.5	72.5	75.1	65.5	70.3	74.8	65.1	69.9
All unemployed									
- number	6	8	14	863	531	1,394	13,541	8,665	22,206
- rate (%)	3.4	4.5	4.0	3.3	2.0	2.7	4.8	3.0	3.9
Economically inactive									
- number	37	60	97	6,492	8,945	15,437	71,240	99,505	170,745
- rate (%)	21.3	33.5	27.5	24.9	34.5	29.7	25.2	34.9	30.1

Table KS601EW KS602EW and KS603EW

Hours worked	% of people aged 16-74 in employment					
	Full time (more than 30 hrs)			Part tim	ne (30 hrs or les	ss)
	This Area	D. Dales	Derbyshire	This Area	D. Dales	Derbyshire
All	71.8	67.5	70.3	28.2	32.5	29.7
Males	89.2	84.7	86.5	10.8	15.3	13.5
Females	51.4	47.9	52.1	48.6	52.1	47.9

Table KS604EW

People travelling to work	This Area	D. Dales	Derbyshire
- works mainly at or from home %	12.8	18.6	10.5
- by car or van %	71.7	61.2	65.6
- by public transport or taxi %	2.2	3.5	6.6
- by all other methods of travel %	13.3	16.7	17.4
Average distance travelled km	21.2	17.6	15.2

Table LC7101EW and QS702EW





Parwich

Area type and code
Parish (E04002799)

Workforce (continued)

Industry	Number	% of people age	ed 16-74 in e	mployment	
(people aged 16-74 in employment)	of workers	This Area	D. Dales	Derbyshire	Chart category
Agriculture, forestry and fishing	21	8.7	3.5	1.0	Other
Mining, quarrying and utilities	16	6.6	2.5	1.9	Other
Manufacturing	29	12.0	11.3	14.9	Manufacturing
Construction	22	9.1	8.5	8.5	Other
Wholesale and retail	32	13.3	13.8	16.6	Services
Business services	63	26.1	27.2	25.1	Services
Public services	50	20.7	27.6	27.5	Services
Other services	8	3.3	5.6	4.5	Services

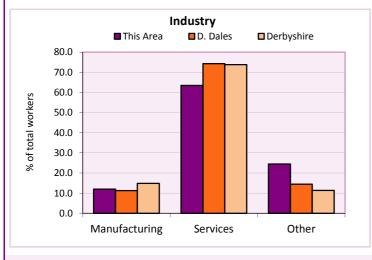
Table KS605EW

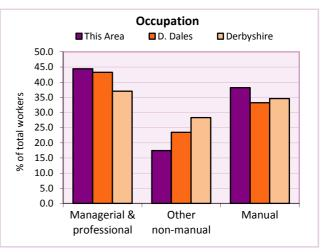
Occupation	Number	% of people ag	ed 16-74 in e	mployment
(people aged 16-74 in employment)	of workers	This Area	D. Dales	Derbyshire
Managers, directors & senior officials	38	15.8	14.0	10.9
Professional	49	20.3	19.2	15.1
Associate professional & technical	20	8.3	10.1	11.0
Administrative & secretarial	15	6.2	9.6	10.9
Skilled trades	54	22.4	15.1	13.3
Caring, leisure & other services	17	7.1	8.1	9.6
Sales & customer service	10	4.1	5.8	7.9
Process, plant & machine operatives	20	8.3	7.4	9.6
Elementary occupations	18	7.5	10.8	11.7

Chart category

Managerial & professional
Managerial & professional
Managerial & professional
Other non-manual
Manual
Other non-manual
Other non-manual
Manual
Manual

Table KS608EW





For an **explanation** of the various terms used in these tables, please see the accompanying **Glossary**.

Extension profiles covering the following topics in more detail will also be available: **Population**, **Economic Activity**, **Equalities**, **Health**, **Households**, **and Housing**.

Profiles in Adobe Acrobat (pdf) format can be downloaded from the Derbyshire Observatory web site, which also provides interactive maps and charts - http://observatory.derbyshire.gov.uk

Please note that figures vary across the Census Profiles as different denominators are used. 2011 Census Table reference numbers are provided beneath each individual table in the Census Profiles should you require further information.

Version: 6.31

