

Policy & Research Division, Derbyshire County Council

Tissington and Lea Hall

Area type and code Parish (E04010588)

Population

Population change since 2001					
Change in		% change			
numbers	This Area	D. Dales	Derbyshire		
-10	-5.9	+2.4	+4.8		

2011 Census Table KS101EW and 2001 Census Table S001

Residents	Number
Total resident population	159
in householdsin communal establishments	159

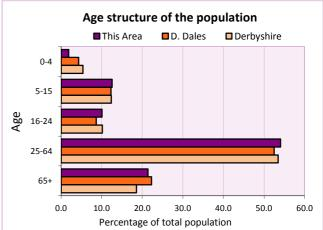
Table KS101EW

Density of populatio	n		
Area	Per	sons per hecta	re
(hectares)	This Area	D. Dales	Derbyshire
1,113	0.1	0.9	3.0

Table KS101FM

Age	Number of	% of total population			
structure	people	This Area	D. Dales	Derbyshire	
0-4 years	3	1.9	4.3	5.4	
5-15 years	20	12.6	12.3	12.4	
16-24 years	16	10.1	8.7	10.2	
25-64 years	86	54.1	52.5	53.5	
65 and over	34	21.4	22.3	18.6	

Table KS102EW



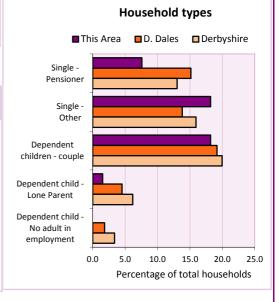
Households

Total households	Average hou	usehold size	(persons)
Number	This Area D. Dales I		Derbyshire
66	2.41	2.31	2.31

Table KS101EW and KS403EW

Household types		% of total households				
	Number	This Area	D. Dales	Derbyshire		
Single person households	17	25.8	28.9	28.9		
Pensioner	5	7.6	15.1	13.0		
Other	12	18.2	13.8	15.9		
Households with dependent children						
All	13	19.7	24.9	27.6		
Couple	12	18.2	19.2	19.9		
Lone parent	1	1.5	4.5	6.2		
No adult in employment	0	0.0	1.8	3.4		
One person with a long-term health problem -						
or disability	0	0.0	3.7	4.5		

Table KS105EW and KS106EW



Car/van ownership	Number of	% of total households		
	households	This Area	D. Dales	Derbyshire
No car or van	6	9.1	14.8	20.1

Table KS404EW



Tissington and Lea Hall

Area type and code Parish (E04010588)

Accommodation

Tenure	Number of	% of t	ds	
	households	This Area	D. Dales	Derbyshire
Owner-occupied	20	30.3	73.2	71.4
Rented from council/housing association	0	0.0	12.2	15.3
Private/other rented	44	66.7	12.6	12.0
Living rent free	2	3.0	2.1	1.3

Table KS402EW

Amenities	Number of	% of total households		ds
	households	This Area	D. Dales	Derbyshire
Overcrowded households	4	6.1	3.3	3.7
Households without central heating	5	7.6	2.4	2.0

Total household spaces 72

Table KS403EW

Table KS401EW

Type of accommodation	Number of	% of tota	l household s	paces
	household			
	spaces	This Area	D. Dales	Derbyshire
Detached	37	51.4	40.3	31.8
Semi-detached	23	31.9	30.2	38.7
Terraced	10	13.9	19.6	20.6
Flat/maisonette/apartment	2	2.8	9.7	8.6
Other	0	0.0	0.2	0.3

Table KS401EW

Marital status

Marital status	Number of	% of people aged 16+			
	people	This Area	D. Dales	Derbyshire	
Single	36	26.5	25.4	29.3	
Married	81	59.6	54.8	50.5	
Same-sex civil partnership	0	0.0	0.3	0.2	
Separated	2	1.5	2.1	2.4	
Divorced	10	7.4	9.0	9.9	
Widowed / surviving partner	7	5.1	8.4	7.7	

Table KS103EW

Health

Health	Number of	% of total population		
	people	This Area	D. Dales	Derbyshire
People whose day-to-day activities are limited	33	20.8	18.5	20.4
People with 'bad' general health	8	5.0	4.5	6.2
People providing unpaid care	27	17.0	12.7	12.1

Table KS301EW



Tissington and Lea Hall

Area type and code Parish (E04010588)

Ethnicity

Ethnic group	Number of	% of t	otal population	
	people	This Area	D. Dales	Derbyshire
White British	156	98.1	96.8	95.8
Black and Minority Ethnic (BME)	3	1.9	3.2	4.2
White Other	3	1.9	1.8	1.7
Mixed/multiple ethnic groups	0	0.0	0.7	0.9
Asian/Asian British	0	0.0	0.6	1.1
Black/African/Caribbean/Black British	0	0.0	0.1	0.4
Other ethnic group	0	0.0	0.0	0.1

Table KS201EW

Religion

Religion	Number of	% of to	otal population	
	people	This Area	D. Dales	Derbyshire
Christian	134	84.3	68.7	63.6
Buddhist	0	0.0	0.2	0.2
Hindu	0	0.0	0.1	0.2
Jewish	1	0.6	0.1	0.0
Muslim	0	0.0	0.2	0.3
Sikh	0	0.0	0.0	0.3
Other religions	3	1.9	0.3	0.4
No religion	15	9.4	23.2	28.0
Not stated	6	3.8	7.2	7.0

Table KS209EW

Migration

Country of birth by year of arrival in the UK	Number of	% of total residents			
	people	This Area	D. Dales	Derbyshire	
From within the UK total	157	98.7	96.7	96.7	
From outside the UK total	2	1.3	3.3	3.3	
of which					
- Ireland	0	0.0	0.3	0.3	
- Other EU country	0	0.0	0.9	0.9	
- European (Non-EU country)	0	0.0	0.1	0.1	
- Other parts of the world	2	1.3	1.6	1.6	

Table LC2804EW

Length of residence in the UK	Number of	% of	% of total residents		
	people	This Area	D. Dales	Derbyshire	
Less than 2 years	0	0.0	0.3	0.3	
2 years or more but less than 5 years	0	0.0	0.4	0.5	
5 years or more but less than 10 years	0	0.0	0.5	0.6	
10 years or more	2	1.3	2.1	2.0	
Born in the UK	157	98.7	96.7	96.7	

Table QS803EW



Tissington and Lea Hall

Area type and code Parish (E04010588)

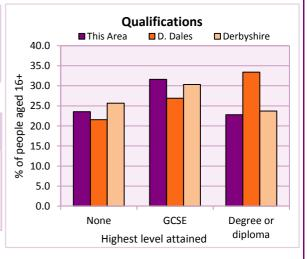
Education

Full-time	Number	% of popu	lation in age	group
students	Number	This Area	D. Dales	Derbyshire
aged 16-17	1	50.0	88.6	86.3
aged 18-74	2	1.6	2.4	2.9

Table KS501EW

O 1:0: 1:	5 1	o/ f II		146			
Qualifications	People	% of all people aged 16+					
	(aged 16+)	This Area	D. Dales	Derbyshire			
No qualifications	32	23.5	21.5	25.7			
Highest level attained							
GCSE	43	31.6	26.9	30.3			
Degree or diploma	31	22.8	33.4	23.7			

Table KS501EW



Workforce

Economic activity				Р	eople aged	16-74			
	Th	This Area		Der	Derbyshire Dales		Derbyshire		
	Males F	emales	All	Males	Females	All	Males	Females	All
Economically active									
- number	46	40	86	19,566	16,975	36,541	211,349	185,704	397,053
- rate (%)	73.0	60.6	66.7	75.1	65.5	70.3	74.8	65.1	69.9
All unemployed									
- number	0	1	1	863	531	1,394	13,541	8,665	22,206
- rate (%)	0.0	1.5	0.8	3.3	2.0	2.7	4.8	3.0	3.9
Economically inactive									
- number	17	26	43	6,492	8,945	15,437	71,240	99,505	170,745
- rate (%)	27.0	39.4	33.3	24.9	34.5	29.7	25.2	34.9	30.1

Table KS601EW KS602EW and KS603EW

Hours worked	% of people aged 16-74 in employment					
	Full time (more than 30 hrs)			Part time (30 hrs or less)		
	This Area	D. Dales	Derbyshire	This Area	D. Dales	Derbyshire
All	69.4	67.5	70.3	30.6	32.5	29.7
Males	87.0	84.7	86.5	13.0	15.3	13.5
Females	48.7	47.9	52.1	51.3	52.1	47.9

Table KS604EW

People travelling to work	This Area	D. Dales	Derbyshire
- works mainly at or from home %	26.6	18.6	10.5
- by car or van %	58.5	61.2	65.6
- by public transport or taxi %	5.3	3.5	6.6
- by all other methods of travel %	9.6	16.7	17.4
Average distance travelled km	19.2	17.6	15.2

Table LC7101EW and QS702EW



Tissington and Lea Hall

Area type and code Parish (E04010588)

Workforce (continued)

Industry	Number	% of people ago	ed 16-74 in e	mployment	
(people aged 16-74 in employment)	of workers	This Area	D. Dales	Derbyshire	Chart category
Agriculture, forestry and fishing	15	17.6	3.5	1.0	Other
Mining, quarrying and utilities	2	2.4	2.5	1.9	Other
Manufacturing	7	8.2	11.3	14.9	Manufacturing
Construction	5	5.9	8.5	8.5	Other
Wholesale and retail	9	10.6	13.8	16.6	Services
Business services	28	32.9	27.2	25.1	Services
Public services	15	17.6	27.6	27.5	Services
Other services	4	4.7	5.6	4.5	Services

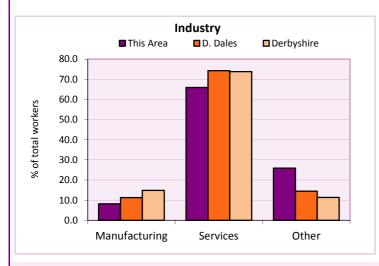
Table KS605EW

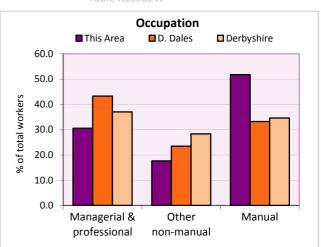
Occupation	Number	% of people a	ged 16-74 in e	mployment
(people aged 16-74 in employment)	of workers	This Area	D. Dales	Derbyshire
Managers, directors & senior officials	9	10.6	14.0	10.9
Professional	7	8.2	19.2	15.1
Associate professional & technical	10	11.8	10.1	11.0
Administrative & secretarial	6	7.1	9.6	10.9
Skilled trades	26	30.6	15.1	13.3
Caring, leisure & other services	5	5.9	8.1	9.6
Sales & customer service	4	4.7	5.8	7.9
Process, plant & machine operatives	6	7.1	7.4	9.6
Elementary occupations	12	14.1	10.8	11.7

Chart category

Managerial & professional
Managerial & professional
Managerial & professional
Other non-manual
Manual
Other non-manual
Other non-manual
Manual
Manual

Table KS608EW





For an **explanation** of the various terms used in these tables, please see the accompanying **Glossary**.

Extension profiles covering the following topics in more detail will also be available: **Population**, **Economic Activity**, **Equalities**, **Health**, **Households**, **and Housing**.

Profiles in Adobe Acrobat (pdf) format can be downloaded from the Derbyshire Observatory web site, which also provides interactive maps and charts - http://observatory.derbyshire.gov.uk

Please note that figures vary across the Census Profiles as different denominators are used. 2011 Census Table reference numbers are provided beneath each individual table in the Census Profiles should you require further information.

Version: 6.31

