

Policy & Research Division, Derbyshire County Council

Winster

Area type and code Parish (E04002819)

Population

Population change since 2001						
Change in	% change					
numbers	This Area	D. Dales	Derbyshire			
-33	-5.2	+2.4	+4.8			

2011 Census Table KS101EW and 2001 Census Table S001

Residents	Number
Total resident population - in households	600 600
- in communal establishments	0

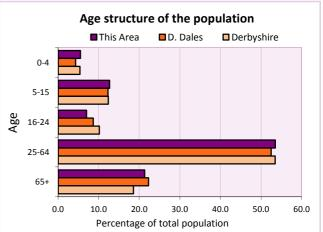
Table KS101EW

Density of population						
Area	Perso	ns per hectare	9			
(hectares)	This Area	D. Dales	Derbyshire			
448	1.3	0.9	3.0			

Table KS101EW

Age	Number of	% of total population			
structure	people	This Area	D. Dales	Derbyshire	
0-4 years	33	5.5	4.3	5.4	
5-15 years	76	12.7	12.3	12.4	
16-24 years	42	7.0	8.7	10.2	
25-64 years	321	53.5	52.5	53.5	
65 and over	128	21.3	22.3	18.6	

Table KS102EW



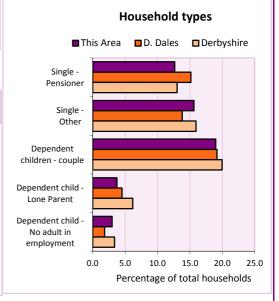
Households

Total households	Average hou	usehold size	(persons)
Number	This Area	D. Dales	Derbyshire
269	2.23	2.31	2.31

Table KS101EW and KS403EW

Household types		% of total households			
	Number	This Area	D. Dales	Derbyshire	
Single person households	76	28.3	28.9	28.9	
Pensioner	34	12.6	15.1	13.0	
Other	42	15.6	13.8	15.9	
Households with dependent	t children				
All	67	24.9	24.9	27.6	
Couple	51	19.0	19.2	19.9	
Lone parent	10	3.7	4.5	6.2	
No adult in employment	8	3.0	1.8	3.4	
One person with a long-te	rm health	problem -			
or disability	7	2.6	3.7	4.5	

Table KS105EW and KS106EW



Car/van ownership	Number of	% of total households		
	households	This Area	D. Dales	Derbyshire
No car or van	35	13.0	14.8	20.1

Table KS404EW



Winster

Area type and code Parish (E04002819)

Accommodation

Tenure	Number of	Number of % of total household		
	households	This Area	D. Dales	Derbyshire
Owner-occupied	202	75.1	73.2	71.4
Rented from council/housing association	36	13.4	12.2	15.3
Private/other rented	25	9.3	12.6	12.0
Living rent free	6	2.2	2.1	1.3

Table KS402EW

Amenities	Number of	% of total households		
	households	This Area	D. Dales	Derbyshire
Overcrowded households	8	3.0	3.3	3.7
Households without central heating	6	2.2	2.4	2.0

Total household spaces 320

Table KS403EW

Table KS401EW

Type of accommodation	Number of household	% of tota	paces	
	spaces	This Area	D. Dales	Derbyshire
Detached	119	37.2	40.3	31.8
Semi-detached	120	37.5	30.2	38.7
Terraced	72	22.5	19.6	20.6
Flat/maisonette/apartment	7	2.2	9.7	8.6
Other	2	0.6	0.2	0.3

Table KS401EW

Marital status

Marital status	Number of	% of people aged 16+			
	people	This Area	D. Dales	Derbyshire	
Single	104	21.2	25.4	29.3	
Married	283	57.6	54.8	50.5	
Same-sex civil partnership	3	0.6	0.3	0.2	
Separated	15	3.1	2.1	2.4	
Divorced	52	10.6	9.0	9.9	
Widowed / surviving partner	34	6.9	8.4	7.7	

Table KS103EW

Health

Health	Number of	% of total population			
	people	This Area	D. Dales	Derbyshire	
People whose day-to-day activities are limited	107	17.8	18.5	20.4	
People with 'bad' general health	18	3.0	4.5	6.2	
People providing unpaid care	64	10.7	12.7	12.1	

Table KS301EW



Winster

Area type and code Parish (E04002819)

Ethnicity

Ethnic group	Number of	r of % of total population		n	
	people	This Area	D. Dales	Derbyshire	
White British	587	97.8	96.8	95.8	
Black and Minority Ethnic (BME)	13	2.2	3.2	4.2	
White Other	11	1.8	1.8	1.7	
Mixed/multiple ethnic groups	1	0.2	0.7	0.9	
Asian/Asian British	1	0.2	0.6	1.1	
Black/African/Caribbean/Black British	0	0.0	0.1	0.4	
Other ethnic group	0	0.0	0.0	0.1	

Table KS201EW

Religion

Religion	Number of	% of to	otal population	
	people	This Area	D. Dales	Derbyshire
Christian	354	59.0	68.7	63.6
Buddhist	3	0.5	0.2	0.2
Hindu	0	0.0	0.1	0.2
Jewish	0	0.0	0.1	0.0
Muslim	0	0.0	0.2	0.3
Sikh	0	0.0	0.0	0.3
Other religions	4	0.7	0.3	0.4
No religion	198	33.0	23.2	28.0
Not stated	41	6.8	7.2	7.0

Table KS209EW

Migration

Country of birth by year of arrival in the UK	Number of	% of total residents		
	people	This Area	D. Dales	Derbyshire
From within the UK total	587	97.8	96.7	96.7
From outside the UK total	13	2.2	3.3	3.3
of which				
- Ireland	1	0.2	0.3	0.3
- Other EU country	5	0.8	0.9	0.9
- European (Non-EU country)	1	0.2	0.1	0.1
- Other parts of the world	6	1.0	1.6	1.6

Table LC2804EW

Length of residence in the UK	Number of % of total resider			
	people	This Area	D. Dales	Derbyshire
Less than 2 years	0	0.0	0.3	0.3
2 years or more but less than 5 years	4	0.7	0.4	0.5
5 years or more but less than 10 years	1	0.2	0.5	0.6
10 years or more	8	1.3	2.1	2.0
Born in the UK	587	97.8	96.7	96.7

Table QS803EW



Winster

Area type and code Parish (E04002819)


Education

Full-time	Number	% of popu	lation in age	group
students	Number	This Area	D. Dales	Derbyshire
aged 16-17	9	81.8	88.6	86.3
aged 18-74	9	2.1	2.4	2.9

Table KS501EW

Qualifications	People	% of all people aged 16+					
	(aged 16+)	This Area	D. Dales	Derbyshire			
No qualifications	105	21.4	21.5	25.7			
Highest level attained							
GCSE	108	22.0	26.9	30.3			
Degree or diploma	199	40.5	33.4	23.7			

Table KS501EW



Workforce

Economic activity	People aged 16-74								
	Т	his Area		Der	byshire Dal	es	[Derbyshire	
	Males F	emales	All	Males	Females	All	Males	Females	All
Economically active									
- number	162	149	311	19,566	16,975	36,541	211,349	185,704	397,053
- rate (%)	75.3	66.8	71.0	75.1	65.5	70.3	74.8	65.1	69.9
All unemployed									
- number	9	6	15	863	531	1,394	13,541	8,665	22,206
- rate (%)	4.2	2.7	3.4	3.3	2.0	2.7	4.8	3.0	3.9
Economically inactive									
- number	53	74	127	6,492	8,945	15,437	71,240	99,505	170,745
- rate (%)	24.7	33.2	29.0	24.9	34.5	29.7	25.2	34.9	30.1

Table KS601EW KS602EW and KS603EW

Hours worked		% of people aged 16-74 in employment					
	Full time	(more than 30			ne (30 hrs or les	ss)	
	This Area	D. Dales	Derbyshire	This Area	D. Dales	Derbyshire	
All	63.8	67.5	70.3	36.2	32.5	29.7	
Males	86.0	84.7	86.5	14.0	15.3	13.5	
Females	40.6	47.9	52.1	59.4	52.1	47.9	

Table KS604EW

People travelling to work	This Area	D. Dales	Derbyshire
- works mainly at or from home %	25.0	18.6	10.5
- by car or van %	63.7	61.2	65.6
- by public transport or taxi %	2.0	3.5	6.6
- by all other methods of travel %	9.3	16.7	17.4
Average distance travelled km	18.1	17.6	15.2

Table LC7101EW and QS702EW



Page



Winster

Area type and code Parish (E04002819)

Workforce (continued)

Industry	Number	% of people age	ed 16-74 in e	mployment	
(people aged 16-74 in employment)	of workers	This Area	D. Dales	Derbyshire	Chart category
Agriculture, forestry and fishing	10	3.4	3.5	1.0	Other
Mining, quarrying and utilities	6	2.0	2.5	1.9	Other
Manufacturing	17	5.8	11.3	14.9	Manufacturing
Construction	26	8.9	8.5	8.5	Other
Wholesale and retail	32	10.9	13.8	16.6	Services
Business services	72	24.6	27.2	25.1	Services
Public services	110	37.5	27.6	27.5	Services
Other services	20	6.8	5.6	4.5	Services

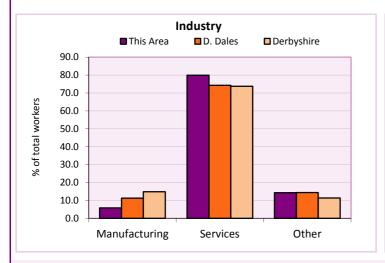
Table KS605EW

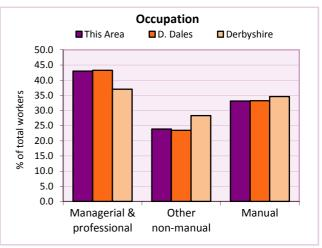
Occupation	Number	% of people a	ged 16-74 in e	mployment
(people aged 16-74 in employment)	of workers	This Area	D. Dales	Derbyshire
Managers, directors & senior officials	29	9.9	14.0	10.9
Professional	61	20.8	19.2	15.1
Associate professional & technical	36	12.3	10.1	11.0
Administrative & secretarial	32	10.9	9.6	10.9
Skilled trades	44	15.0	15.1	13.3
Caring, leisure & other services	25	8.5	8.1	9.6
Sales & customer service	13	4.4	5.8	7.9
Process, plant & machine operatives	20	6.8	7.4	9.6
Elementary occupations	33	11.3	10.8	11.7

Chart category

Managerial & professional Managerial & professional Managerial & professional Other non-manual Manual Other non-manual Other non-manual Manual

Table KS608EW





For an **explanation** of the various terms used in these tables, please see the accompanying **Glossary**.

Extension profiles covering the following topics in more detail will also be available: Population, Economic Activity, Equalities, Health, Households, and Housing.

Profiles in Adobe Acrobat (pdf) format can be downloaded from the Derbyshire Observatory web site, which also provides interactive maps and charts - http://observatory.derbyshire.gov.uk

Please note that figures vary across the Census Profiles as different denominators are used. 2011 Census Table reference numbers are provided beneath each individual table in the Census Profiles should you require further information.

Version: 6.31

