

Policy & Research Division, Derbyshire County Council

Hope

Area type and code Parish (E04002852)

Population

Population change since 2001						
Change in	% change					
numbers	This Area	High Peak	Derbyshire			
+25	+3.0	+1.6	+4.8			

2011 Census Table KS101EW and 2001 Census Table S001

Residents	Number
Total resident population	864
in householdsin communal establishments	864

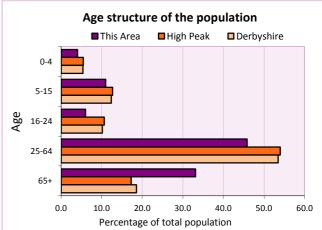
Table KS101EW

Density of population						
Area	Pe	rsons per hectar	e			
(hectares)	This Area	High Peak	Derbyshire			
1,200	0.7	1.7	3.0			

Table KS101EW

Age structure	Number of people	% of total population This Area High Peak Derbyshi			
0-4 years	35	4.1	5.5	5.4	
5-15 years	95	11.0	12.7	12.4	
16-24 years	52	6.0	10.6	10.2	
25-64 years	396	45.8	54.0	53.5	
65 and over	286	33.1	17.2	18.6	

Table KS102EW



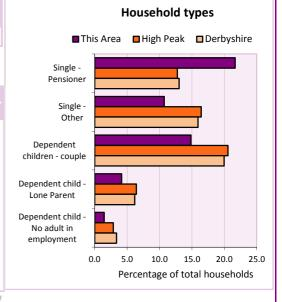
Households

Total households	Average household size (persons)			
Number	This Area	High Peak	Derbyshire	
411	2.10	2.33	2.31	

Table KS101EW and KS403EW

Household types		% of total households				
	Number	This Area	High Peak	Derbyshire		
Single person households	133	32.4	29.2	28.9		
Pensioner	89	21.7	12.7	13.0		
Other	44	10.7	16.4	15.9		
Households with dependen						
All	81	19.7	28.4	27.6		
Couple	61	14.8	20.5	19.9		
Lone parent	17	4.1	6.4	6.2		
No adult in employment	6	1.5	2.9	3.4		
One person with a long-term health problem -						
or disability	20	4.9	4.4	4.5		

Table KS105EW and KS106EW



Car/van ownership	Number of	% of total households		
	households	This Area	High Peak	Derbyshire
No car or van	82	20.0	19.6	20.1

Table KS404EW



Hope

Area type and code
Parish (E04002852)

Accommodation

Tenure	Number of	of % of total households		
	households	This Area	High Peak	Derbyshire
Owner-occupied	279	67.9	72.6	71.4
Rented from council/housing association	70	17.0	12.7	15.3
Private/other rented	55	13.4	13.4	12.0
Living rent free	7	1.7	1.2	1.3

Table KS402EW

Amenities	Number of	% of total households		
	households	This Area	High Peak	Derbyshire
Overcrowded households	35	8.5	4.8	3.7
Households without central heating	4	1.0	2.3	2.0

Total household spaces 444

Table KS403EW

Table KS401EW

Type of accommodation	Number of	% of tota	al household s	paces
	household			
	spaces	This Area	High Peak	Derbyshire
Detached	136	30.6	23.5	31.8
Semi-detached	154	34.7	29.2	38.7
Terraced	102	23.0	34.4	20.6
Flat/maisonette/apartment	49	11.0	12.6	8.6
Other	3	0.7	0.2	0.3

Table KS401EW

Marital status

Marital status	Number of	% of people aged 16+			
	people	This Area	High Peak	Derbyshire	
Single	150	20.4	30.9	29.3	
Married	433	59.0	49.1	50.5	
Same-sex civil partnership	4	0.5	0.2	0.2	
Separated	15	2.0	2.4	2.4	
Divorced	56	7.6	9.9	9.9	
Widowed / surviving partner	76	10.4	7.4	7.7	

Table KS103EW

Health

Health	Number of	% of total population			
	people	This Area	High Peak	Derbyshire	
People whose day-to-day activities are limited	217	25.1	18.1	20.4	
People with 'bad' general health	57	6.6	5.2	6.2	
People providing unpaid care	123	14.2	11.3	12.1	

Table KS301EW



Hope

Area type and code Parish (E04002852)

Ethnicity

Ethnic group	Number of	% of total population		
	people	This Area	High Peak	Derbyshire
White British	826	95.6	95.9	95.8
Black and Minority Ethnic (BME)	38	4.4	4.1	4.2
White Other	16	1.9	2.0	1.7
Mixed/multiple ethnic groups	11	1.3	1.0	0.9
Asian/Asian British	9	1.0	0.8	1.1
Black/African/Caribbean/Black British	2	0.2	0.2	0.4
Other ethnic group	0	0.0	0.1	0.1

Table KS201EW

Religion

Religion	Number of	% of total population			
	people	This Area	High Peak	Derbyshire	
Christian	565	65.4	64.1	63.6	
Buddhist	0	0.0	0.3	0.2	
Hindu	4	0.5	0.1	0.2	
Jewish	0	0.0	0.0	0.0	
Muslim	4	0.5	0.2	0.3	
Sikh	0	0.0	0.0	0.3	
Other religions	3	0.3	0.4	0.4	
No religion	205	23.7	27.6	28.0	
Not stated	83	9.6	7.2	7.0	

Table KS209EW

Migration

Country of birth by year of arrival in the UK	Number of	% of total residents			
	people	This Area	High Peak	Derbyshire	
From within the UK total	835	96.6	96.4	96.7	
From outside the UK total	29	3.4	3.6	3.3	
of which					
- Ireland	7	0.8	0.5	0.3	
- Other EU country	2	0.2	0.8	0.9	
- European (Non-EU country)	7	0.8	0.2	0.1	
- Other parts of the world	13	1.5	1.7	1.6	

Table LC2804EW

Length of residence in the UK	Number of	% of total residents		
	people	This Area	High Peak	Derbyshire
Less than 2 years	1	0.1	0.2	0.3
2 years or more but less than 5 years	2	0.2	0.5	0.5
5 years or more but less than 10 years	3	0.3	0.6	0.6
10 years or more	23	2.7	2.2	2.0
Born in the UK	835	96.6	96.4	96.7

Table QS803EW



Hope

Area type and code Parish (E04002852)

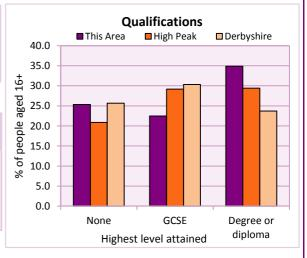
Education

Full-time	Number	% of pop	ulation in age	group
students	Number	This Area	High Peak	Derbyshire
aged 16-17	15	100.0	88.0	86.3
aged 18-74	13	2.3	3.9	2.9

Table KS501EW

Qualifications	People	% of all people aged 16+						
	(aged 16+)	This Area	High Peak	Derbyshire				
No qualifications	186	25.3	20.9	25.7				
Highest level attained								
GCSE	165	22.5	29.2	30.3				
Degree or diploma	256	34.9	29.4	23.7				





Workforce

Economic activity				P	eople aged	16-74			
		This Area			High Peak		Derbyshire		
	Males	Females	All	Males	Females	All	Males	Females	All
Economically active									
- number	205	193	398	25,645	22,915	48,560	211,349	185,704	397,053
- rate (%)	73.5	65.9	69.6	76.3	67.8	72.1	74.8	65.1	69.9
All unemployed									
- number	6	6	12	1,563	1,013	2,576	13,541	8,665	22,206
- rate (%)	2.2	2.0	2.1	4.7	3.0	3.8	4.8	3.0	3.9
Economically inactive									
- number	74	100	174	7,965	10,864	18,829	71,240	99,505	170,745
- rate (%)	26.5	34.1	30.4	23.7	32.2	27.9	25.2	34.9	30.1

Table KS601EW KS602EW and KS603EW

Hours worked	% of people aged 16-74 in employment						
	Full time (more than 30 hrs)			Part time (30 hrs or less)			
	This Area	High Peak	Derbyshire	This Area	High Peak	Derbyshire	
All	64.7	70.0	70.3	35.3	30.0	29.7	
Males	81.3	85.6	86.5	18.7	14.4	13.5	
Females	47.1	52.8	52.1	52.9	47.2	47.9	

Table KS604EW

People travelling to work	This Area	High Peak	Derbyshire
- works mainly at or from home %	19.4	12.2	10.5
- by car or van %	70.1	59.4	65.6
- by public transport or taxi %	6.7	8.4	6.6
- by all other methods of travel %	3.7	20.0	17.4
Average distance travelled km	17.9	15.7	15.2

Table LC7101EW and QS702EW





Hope

Workforce (continued)

Industry	Number	% of people ag			
(people aged 16-74 in employment)	of workers	This Area	High Peak	Derbyshire	Chart category
Agriculture, forestry and fishing	14	3.6	1.0	1.0	Other
Mining, quarrying and utilities	6	1.6	2.0	1.9	Other
Manufacturing	43	11.2	13.3	14.9	Manufacturing
Construction	26	6.8	7.6	8.5	Other
Wholesale and retail	57	14.8	14.4	16.6	Services
Business services	110	28.6	27.4	25.1	Services
Public services	109	28.3	29.6	27.5	Services
Other services	20	5.2	4.7	4.5	Services

Table KS605EW

Occupation (people aged 16-74 in employment)	Number of workers	% of people ag This Area	ged 16-74 in e High Peak	mployment Derbyshire
Managers, directors & senior officials Professional	63 75	16.4 19.5	11.3 17.8	10.9 15.1
Associate professional & technical	41	10.6	11.7	11.0
Administrative & secretarial Skilled trades	35 55	9.1 14.3	10.1 12.6	10.9 13.3
Caring, leisure & other services Sales & customer service	33 29	8.6 7.5	10.0 7.0	9.6 7.9
Process, plant & machine operatives	24	6.2	9.0	9.6
Elementary occupations	30	7.8	10.4	11.7

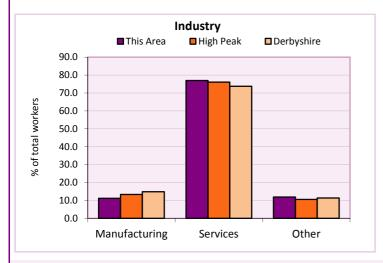
Chart category

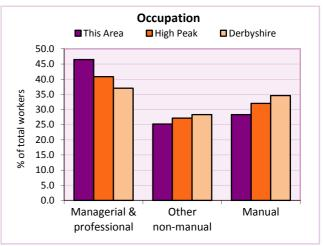
Managerial & professional
Managerial & professional
Managerial & professional
Other non-manual
Manual
Other non-manual
Other non-manual
Manual
Manual

Area type and code

Parish (E04002852)

Table KS608EW





For an **explanation** of the various terms used in these tables, please see the accompanying **Glossary**.

Extension profiles covering the following topics in more detail will also be available: **Population**, **Economic Activity**, **Equalities**, **Health**, **Households**, **and Housing**.

Profiles in Adobe Acrobat (pdf) format can be downloaded from the Derbyshire Observatory web site, which also provides interactive maps and charts - http://observatory.derbyshire.gov.uk

Please note that figures vary across the Census Profiles as different denominators are used. 2011 Census Table reference numbers are provided beneath each individual table in the Census Profiles should you require further information.

Version: 6.31

Page

