

Policy & Research Division, Derbyshire County Council

Smisby

Area type and code Parish (E04002923)

Population

Population change since 2001						
Change in		% change				
numbers	This Area	S. Derbyshire	Derbyshire			
+6	+2.3	+16.0	+4.8			

2011 Census Table KS101EW and 2001 Census Table S001

Residents	Number
Total resident population - in households	270 270
- in communal establishments	0

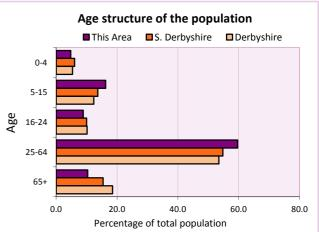
Table KS101EW

Density of population						
Area	Pe	rsons per hectar	e			
(hectares)	This Area	S. Derbyshire	Derbyshire			
597	0.5	2.8	3.0			

Table KS101EW

Age structure	Number of people	% of total population This Area S. Derbyshire Derbyshire				
0-4 years 5-15 years 16-24 years 25-64 years 65 and over	13	4.8	6.1	5.4		
	44	16.3	13.7	12.4		
	24	8.9	10.0	10.2		
	161	59.6	54.8	53.5		
	28	10.4	15.5	18.6		

Table KS102EW



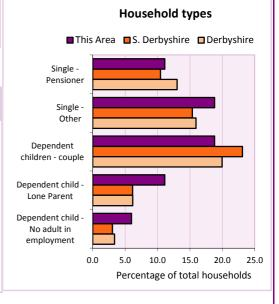
Households

Total households	Average household size (persons)		
Number	er This Area S. Derbyshire Derb		
117	2.31	2.43	2.31

Table KS101EW and KS403EW

Household types		% of total households			
	Number	This Area	S. Derbyshire	Derbyshire	
Single person households	35	29.9	25.8	28.9	
Pensioner	13	11.1	10.4	13.0	
Other	22	18.8	15.4	15.9	
Households with dependent	t children				
All	38	32.5	30.9	27.6	
Couple	22	18.8	23.1	19.9	
Lone parent	13	11.1	6.1	6.2	
No adult in employment	7	6.0	3.0	3.4	
One person with a long-term health problem -					
or disability	3	2.6	4.6	4.5	





Car/van ownership	Number of	% of total households		
	households	This Area S.	Derbyshire	Derbyshire
No car or van	13	11.1	13.5	20.1

Table KS404EW



Smisby

Area type and code Parish (E04002923)

Accommodation

Tenure	Number of	% of	ds	
	households	This Area	S. Derbyshire	Derbyshire
Owner-occupied	89	76.1	75.8	71.4
Rented from council/housing association	7	6.0	9.9	15.3
Private/other rented	21	17.9	13.0	12.0
Living rent free	0	0.0	1.2	1.3

Table KS402EW

Amenities	Number of	% of total households		
	households	This Area S. De	erbyshire	Derbyshire
Overcrowded households	4	3.4	3.2	3.7
Households without central heating	3	2.6	2.0	2.0

Total household spaces 130

Table KS403EW

Table KS401EW

Type of accommodation	Number of	% of tota	l household s	paces
	household			
	spaces	This Area S.	. Derbyshire	Derbyshire
Detached	63	48.5	39.8	31.8
Semi-detached	16	12.3	34.9	38.7
Terraced	43	33.1	18.1	20.6
Flat/maisonette/apartment	8	6.2	6.5	8.6
Other	0	0.0	0.7	0.3

Table KS401EW

Marital status

Marital status	Number of	% (% of people aged 16+			
	people	This Area	S. Derbyshire	Derbyshire		
Single	61	28.6	28.7	29.3		
Married	101	47.4	52.7	50.5		
Same-sex civil partnership	2	0.9	0.2	0.2		
Separated	2	0.9	2.5	2.4		
Divorced	30	14.1	9.4	9.9		
Widowed / surviving partner	17	8.0	6.6	7.7		

Table KS103EW

Health

Health	Number of	% of total population			
	people	This Area	S. Derbyshire	Derbyshire	
People whose day-to-day activities are limited	36	13.3	17.5	20.4	
People with 'bad' general health	11	4.1	4.9	6.2	
People providing unpaid care	29	10.7	11.1	12.1	

Table KS301EW



Smisby

Area type and code Parish (E04002923)

Ethnicity

Ethnic group	Number of	%	of total population	1
	people	This Area	S. Derbyshire	Derbyshire
White British	258	95.6	94.0	95.8
Black and Minority Ethnic (BME)	12	4.4	6.0	4.2
White Other	2	0.7	1.7	1.7
Mixed/multiple ethnic groups	3	1.1	1.1	0.9
Asian/Asian British	6	2.2	2.5	1.1
Black/African/Caribbean/Black British	1	0.4	0.4	0.4
Other ethnic group	0	0.0	0.1	0.1

Table KS201EW

Religion

Religion	Number of	% o	f total population	
	people	This Area	S. Derbyshire	Derbyshire
Christian	181	67.0	64.0	63.6
Buddhist	0	0.0	0.2	0.2
Hindu	0	0.0	0.3	0.2
Jewish	0	0.0	0.0	0.0
Muslim	2	0.7	0.3	0.3
Sikh	0	0.0	1.5	0.3
Other religions	0	0.0	0.4	0.4
No religion	60	22.2	26.8	28.0
Not stated	27	10.0	6.6	7.0

Table KS209EW

Migration

Country of birth by year of arrival in the UK	Number of	%	of total residents	5
	people	This Area	S. Derbyshire	Derbyshire
From within the UK total	260	96.3	96.1	96.7
From outside the UK total	10	3.7	3.9	3.3
of which				
- Ireland	0	0.0	0.3	0.3
- Other EU country	3	1.1	0.9	0.9
- European (Non-EU country)	0	0.0	0.2	0.1
- Other parts of the world	7	2.6	2.2	1.6

Table LC2804EW

Length of residence in the UK	Number of	%	of total residents	
	people	This Area	S. Derbyshire	Derbyshire
Less than 2 years	0	0.0	0.3	0.3
2 years or more but less than 5 years	2	0.7	0.4	0.5
5 years or more but less than 10 years	1	0.4	0.7	0.6
10 years or more	7	2.6	2.5	2.0
Born in the UK	260	96.3	96.1	96.7

Table QS803EW



Smisby

Area type and code Parish (E04002923)

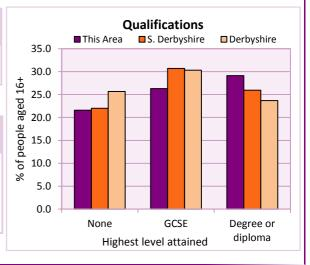
Education

Full-time	Number	% of population in age group				
students	Number	This Area S	S. Derbyshire	Derbyshire		
aged 16-17	5	83.3	89.1	86.3		
aged 18-74	8	4.1	3.0	2.9		

Table KS501EW

Qualifications	People	% of	all people age	d 16+
	(aged 16+)	This Area	S. Derbyshire	Derbyshire
No qualifications	46	21.6	22.0	25.7
Highest level attaine	d			
GCSE	56	26.3	30.7	30.3
Degree or diploma	62	29.1	26.0	23.7

Table KS501EW



Workforce

Economic activity		People aged 16-74							
	Th	nis Area		Sou	th Derbyshi	re	[Derbyshire	
	Males F	emales	All	Males	Females	All	Males	Females	All
Economically active									
- number	77	85	162	26,971	23,387	50,358	211,349	185,704	397,053
- rate (%)	85.6	78.0	81.4	78.0	67.1	72.5	74.8	65.1	69.9
All unemployed									
- number	3	4	7	1,236	889	2,125	13,541	8,665	22,206
- rate (%)	3.3	3.7	3.5	3.6	2.5	3.1	4.8	3.0	3.9
Economically inactive									
- number	13	24	37	7,615	11,477	19,092	71,240	99,505	170,745
- rate (%)	14.4	22.0	18.6	22.0	32.9	27.5	25.2	34.9	30.1

Table KS601EW KS602EW and KS603EW

Hours worked	% of people aged 16-74 in employment					
	Full time (more than 30 hrs)			Part ·	time (30 hrs or le	ss)
	This Area	S. Derbyshire	Derbyshire	This Area	S. Derbyshire	Derbyshire
All	76.3	72.1	70.3	23.7	27.9	29.7
Males	89.2	88.4	86.5	10.8	11.6	13.5
Females	64.1	53.5	52.1	35.9	46.5	47.9

Table KS604EW

People travelling to work	This Area	S. Derbyshire	Derbyshire
- works mainly at or from home %	33.8	10.8	10.5
- by car or van %	61.4	71.5	65.6
- by public transport or taxi %	1.4	3.6	6.6
- by all other methods of travel %	3.4	14.2	17.4
Average distance travelled km	20.1	16.4	15.2

Table LC7101EW and QS702EW





Smisby

Area type and code Parish (E04002923)

Workforce (continued)

Industry	Number	•	aged 16-74 in e		
(people aged 16-74 in employment)	of workers	This Area	S. Derbyshire	Derbyshire	Chart category
Agriculture, forestry and fishing	3	2.0	1.2	1.0	Other
Mining, quarrying and utilities	2	1.3	1.9	1.9	Other
Manufacturing	25	16.4	17.1	14.9	Manufacturing
Construction	7	4.6	7.8	8.5	Other
Wholesale and retail	23	15.1	16.2	16.6	Services
Business services	48	31.6	25.8	25.1	Services
Public services	39	25.7	25.6	27.5	Services
Other services	5	3.3	4.3	4.5	Services

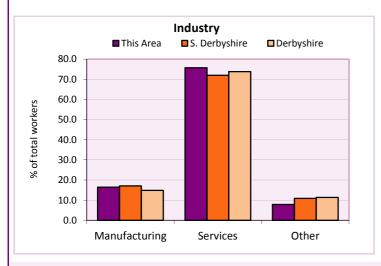
Table KS605EW

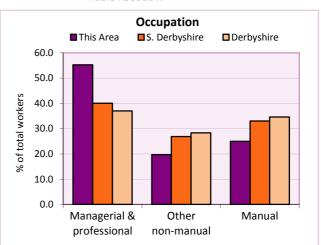
Occupation	Number	% of people	aged 16-74 in e	mployment
(people aged 16-74 in employment)	of workers	This Area	S. Derbyshire	Derbyshire
Managers, directors & senior officials	39	25.7	12.1	10.9
Professional	26	17.1	16.1	15.1
Associate professional & technical	19	12.5	11.8	11.0
Administrative & secretarial	15	9.9	10.9	10.9
Skilled trades	20	13.2	12.4	13.3
Caring, leisure & other services	10	6.6	8.8	9.6
Sales & customer service	5	3.3	7.1	7.9
Process, plant & machine operatives	9	5.9	9.8	9.6
Elementary occupations	9	5.9	10.9	11.7

Chart category

Managerial & professional
Managerial & professional
Managerial & professional
Other non-manual
Manual
Other non-manual
Other non-manual
Manual
Manual

Table KS608EW





For an **explanation** of the various terms used in these tables, please see the accompanying **Glossary**.

Extension profiles covering the following topics in more detail will also be available: **Population**, **Economic Activity**, **Equalities**, **Health**, **Households**, **and Housing**.

Profiles in Adobe Acrobat (pdf) format can be downloaded from the Derbyshire Observatory web site, which also provides interactive maps and charts - http://observatory.derbyshire.gov.uk

Please note that figures vary across the Census Profiles as different denominators are used. 2011 Census Table reference numbers are provided beneath each individual table in the Census Profiles should you require further information.

Version: 6.31

