

Policy & Research Division, Derbyshire County Council

Norbury

Area type and code Ward (E05003362)

Population

Population change since 2001					
Change in	% change				
numbers	This Area	D. Dales	Derbyshire		
+87	+5.4	+2.4	+4.8		

2011 Census Table KS101EW and 2001 Census Table S001

Residents	
	Number
Total resident population	1,700
- in households	1,700
- in communal establishments	0

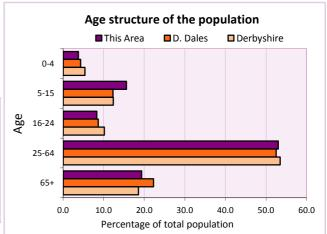
Table KS101EW

Density of populatio	n		
Area	Per	rsons per hectar	re
(hectares)	This Area	D. Dales	Derbyshire
5,442	0.3	0.9	3.0

Table KS101EW

Age	Number of	% of total population			
structure	people	This Area	D. Dales	Derbyshire	
0-4 years	64	3.8	4.3	5.4	
5-15 years	265	15.6	12.3	12.4	
16-24 years	141	8.3	8.7	10.2	
25-64 years	901	53.0	52.5	53.5	
65 and over	329	19.4	22.3	18.6	

Table KS102EW



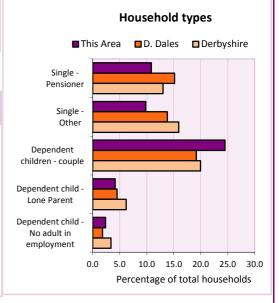
Households

Total households	Average household size (persons)		
Number	r This Area D. Dales Derbys		
674	2.52	2.31	2.31

Table KS101EW and KS403EW

Household types		% of total households				
	Number	This Area	D. Dales	Derbyshire		
Single person households	139	20.6	28.9	28.9		
Pensioner	73	10.8	15.1	13.0		
Other	66	9.8	13.8	15.9		
Households with dependent children						
All	208	30.9	24.9	27.6		
Couple	165	24.5	19.2	19.9		
Lone parent	28	4.2	4.5	6.2		
No adult in employment	16	2.4	1.8	3.4		
One person with a long-term health problem -						
or disability	36	5.3	3.7	4.5		

Table KS105EW and KS106EW



Car/van ownership	Number of	% of total households		
	households	This Area	D. Dales	Derbyshire
No car or van	35	5.2	14.8	20.1

Table KS404EW



Norbury

Area type and code Ward (E05003362)

Accommodation

Tenure	Number of	% of t	ds	
	households	This Area	D. Dales	Derbyshire
Owner-occupied	546	81.0	73.2	71.4
Rented from council/housing association	29	4.3	12.2	15.3
Private/other rented	86	12.8	12.6	12.0
Living rent free	13	1.9	2.1	1.3

Table KS402EW

Amenities	Number of	% of total households		ds
	households	This Area	D. Dales	Derbyshire
Overcrowded households	12	1.8	3.3	3.7
Households without central heating	29	4.3	2.4	2.0

Total household spaces 730

Table KS403EW

Table KS401EW

Type of accommodation	Number of	% of tota	l household s	paces
	household			
	spaces	This Area	D. Dales	Derbyshire
Detached	482	66.0	40.3	31.8
Semi-detached	173	23.7	30.2	38.7
Terraced	52	7.1	19.6	20.6
Flat/maisonette/apartment	22	3.0	9.7	8.6
Other	1	0.1	0.2	0.3

Table KS401EW

Marital status

Marital status	Number of	% of people aged 16+			
	people	This Area	D. Dales	Derbyshire	
Single	318	23.2	25.4	29.3	
Married	843	61.5	54.8	50.5	
Same-sex civil partnership	1	0.1	0.3	0.2	
Separated	19	1.4	2.1	2.4	
Divorced	96	7.0	9.0	9.9	
Widowed / surviving partner	94	6.9	8.4	7.7	

Table KS103EW

Health

Health	Number of	% of total population		
	people	This Area	D. Dales	Derbyshire
People whose day-to-day activities are limited	252	14.8	18.5	20.4
People with 'bad' general health	43	2.5	4.5	6.2
People providing unpaid care	208	12.2	12.7	12.1

Table KS301EW



Norbury

Area type and code Ward (E05003362)

Ethnicity

Ethnic group	Number of	% of t	otal population	
	people	This Area	D. Dales	Derbyshire
White British	1,670	98.2	96.8	95.8
Black and Minority Ethnic (BME)	30	1.8	3.2	4.2
White Other	23	1.4	1.8	1.7
Mixed/multiple ethnic groups	1	0.1	0.7	0.9
Asian/Asian British	5	0.3	0.6	1.1
Black/African/Caribbean/Black British	1	0.1	0.1	0.4
Other ethnic group	0	0.0	0.0	0.1

Table KS201EW

Religion

Religion	Number of	% of to	otal population	
	people	This Area	D. Dales	Derbyshire
Christian	1,321	77.7	68.7	63.6
Buddhist	1	0.1	0.2	0.2
Hindu	0	0.0	0.1	0.2
Jewish	1	0.1	0.1	0.0
Muslim	2	0.1	0.2	0.3
Sikh	1	0.1	0.0	0.3
Other religions	5	0.3	0.3	0.4
No religion	262	15.4	23.2	28.0
Not stated	107	6.3	7.2	7.0

Table KS209EW

Migration

Country of birth by year of arrival in the UK	Number of	% of total residents		
	people	This Area	D. Dales	Derbyshire
From within the UK total	1,652	97.2	96.7	96.7
From outside the UK total	48	2.8	3.3	3.3
of which				
- Ireland	7	0.4	0.3	0.3
- Other EU country	3	0.2	0.9	0.9
- European (Non-EU country)	7	0.4	0.1	0.1
- Other parts of the world	31	1.8	1.6	1.6

Table LC2804EW

Length of residence in the UK	Number of	% of total residents		
	people	This Area	D. Dales	Derbyshire
Less than 2 years	1	0.1	0.3	0.3
2 years or more but less than 5 years	8	0.5	0.4	0.5
5 years or more but less than 10 years	6	0.4	0.5	0.6
10 years or more	33	1.9	2.1	2.0
Born in the UK	1,652	97.2	96.7	96.7

Table QS803EW



Norbury

Area type and code Ward (E05003362)

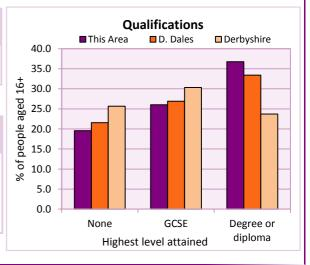
Education

Full-time	Number	% of popu	lation in age	group
students	Number	This Area	D. Dales	Derbyshire
aged 16-17	47	88.7	88.6	86.3
aged 18-74	36	3.1	2.4	2.9

Table KS501EW

Qualifications	People	% of all people aged 16+					
	(aged 16+)	This Area	D. Dales	Derbyshire			
No qualifications	268	19.5	21.5	25.7			
Highest level attained							
GCSE	357	26.0	26.9	30.3			
Degree or diploma	504	36.8	33.4	23.7			





Workforce

Economic activity		People aged 16-74							
		This Area		Derbyshire Dales		es	Derbyshire		
	Males	Females	All	Males	Females	All	Males	Females	All
Economically active									
- number	497	409	906	19,566	16,975	36,541	211,349	185,704	397,053
- rate (%)	81.5	65.7	73.5	75.1	65.5	70.3	74.8	65.1	69.9
All unemployed									
- number	14	10	24	863	531	1,394	13,541	8,665	22,206
- rate (%)	2.3	1.6	1.9	3.3	2.0	2.7	4.8	3.0	3.9
Economically inactive									
- number	113	214	327	6,492	8,945	15,437	71,240	99,505	170,745
- rate (%)	18.5	34.3	26.5	24.9	34.5	29.7	25.2	34.9	30.1

Table KS601EW KS602EW and KS603EW

Hours worked		% of people aged 16-74 in employment						
	Full time	Full time (more than 30 hrs)			ne (30 hrs or les	ss)		
	This Area	D. Dales	Derbyshire	This Area	D. Dales	Derbyshire		
All	69.1	67.5	70.3	30.9	32.5	29.7		
Males	87.0	84.7	86.5	13.0	15.3	13.5		
Females	47.6	47.9	52.1	52.4	52.1	47.9		

Table KS604EW

People travelling to work	This Area	D. Dales	Derbyshire
- works mainly at or from home %	27.0	18.6	10.5
- by car or van %	63.9	61.2	65.6
- by public transport or taxi %	1.2	3.5	6.6
- by all other methods of travel %	7.8	16.7	17.4
Average distance travelled km	22.5	17.6	15.2

Table LC7101EW and QS702EW





Norbury

Area type and code Ward (E05003362)

Workforce (continued)

Industry	Number	% of people age	ed 16-74 in e	mployment	
(people aged 16-74 in employment)	of workers	This Area	D. Dales	Derbyshire	Chart category
Agriculture, forestry and fishing	89	10.2	3.5	1.0	Other
Mining, quarrying and utilities	14	1.6	2.5	1.9	Other
Manufacturing	110	12.6	11.3	14.9	Manufacturing
Construction	76	8.7	8.5	8.5	Other
Wholesale and retail	105	12.0	13.8	16.6	Services
Business services	252	28.8	27.2	25.1	Services
Public services	188	21.5	27.6	27.5	Services
Other services	41	4.7	5.6	4.5	Services

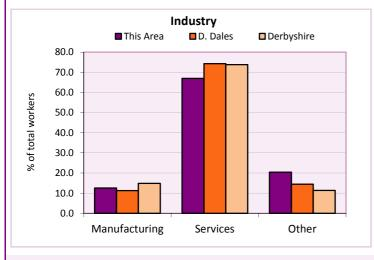
Table KS605EW

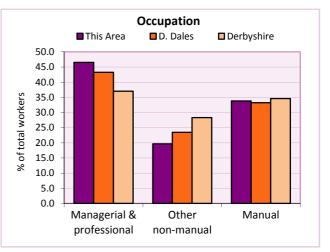
Occupation (people aged 16-74 in employment)	Number of workers	% of people a	ged 16-74 in e D. Dales	mployment Derbyshire
				,
Managers, directors & senior officials	164	18.7	14.0	10.9
Professional	174	19.9	19.2	15.1
Associate professional & technical	69	7.9	10.1	11.0
Administrative & secretarial	81	9.3	9.6	10.9
Skilled trades	168	19.2	15.1	13.3
Caring, leisure & other services	60	6.9	8.1	9.6
Sales & customer service	31	3.5	5.8	7.9
Process, plant & machine operatives	47	5.4	7.4	9.6
Elementary occupations	81	9.3	10.8	11.7

Chart category

Managerial & professional Managerial & professional Managerial & professional Other non-manual Manual Other non-manual Other non-manual Manual

Table KS608EW





For an **explanation** of the various terms used in these tables, please see the accompanying **Glossary**.

Extension profiles covering the following topics in more detail will also be available: **Population**, **Economic Activity**, **Equalities**, **Health**, **Households**, **and Housing**.

Profiles in Adobe Acrobat (pdf) format can be downloaded from the Derbyshire Observatory web site, which also provides interactive maps and charts - http://observatory.derbyshire.gov.uk

Please note that figures vary across the Census Profiles as different denominators are used. 2011 Census Table reference numbers are provided beneath each individual table in the Census Profiles should you require further information.

Version: 6.31

