

Policy & Research Division, Derbyshire County Council

Stanton

Area type and code Ward (E05003363)

Population

Population change since 2001					
Change in		% change			
numbers	This Area	D. Dales	Derbyshire		
-14	-0.7	+2.4	+4.8		

2011 Census Table KS101EW and 2001 Census Table S001

Residents	
	Number
Total resident population	1,874
- in households	1,872
- in communal establishments	2

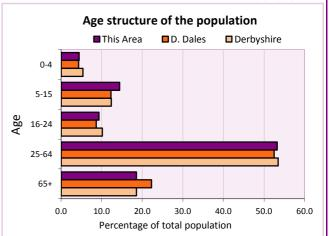
Table KS101EW

Density of population						
Area	Per	sons per hectar	e			
(hectares)	This Area	D. Dales	Derbyshire			
1,687	1.1	0.9	3.0			

Table KS101EW

Age	Number of	% of total population			
structure	people	This Area	D. Dales	Derbyshire	
0-4 years	83	4.4	4.3	5.4	
5-15 years	270	14.4	12.3	12.4	
16-24 years	175	9.3	8.7	10.2	
25-64 years	998	53.3	52.5	53.5	
65 and over	348	18.6	22.3	18.6	

Table KS102EW



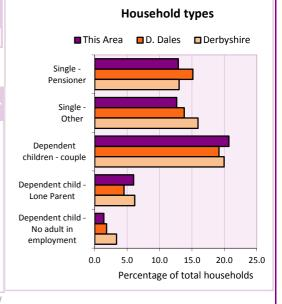
Households

Total households	Average hou	usehold size	(persons)
Number	This Area	D. Dales	Derbyshire
783	2.39	2.31	2.31

Table KS101EW and KS403EW

Household types		% of total households			
	Number	This Area	D. Dales	Derbyshire	
Single person households	200	25.5	28.9	28.9	
Pensioner	101	12.9	15.1	13.0	
Other	99	12.6	13.8	15.9	
Households with dependen	t children				
All	223	28.5	24.9	27.6	
Couple	162	20.7	19.2	19.9	
Lone parent	47	6.0	4.5	6.2	
No adult in employment	11	1.4	1.8	3.4	
One person with a long-term health problem -					
or disability	29	3.7	3.7	4.5	

Table KS105EW and KS106EW



Car/van ownership	Number of	% of total households		
	households	This Area	D. Dales	Derbyshire
No car or van	80	10.2	14.8	20.1

Table KS404EW



Stanton

Area type and code Ward (E05003363)

Accommodation

Tenure	Number of	% of t	ds	
	households	This Area	D. Dales	Derbyshire
Owner-occupied	573	73.2	73.2	71.4
Rented from council/housing association	70	8.9	12.2	15.3
Private/other rented	124	15.8	12.6	12.0
Living rent free	16	2.0	2.1	1.3

Table KS402EW

Amenities	Number of	% of total households		
	households	This Area	D. Dales	Derbyshire
Overcrowded households	18	2.3	3.3	3.7
Households without central heating	11	1.4	2.4	2.0

Total household spaces 852

Table KS403EW

Table KS401EW

Type of accommodation	Number of	% of tota	l household s	paces
	household			
	spaces	This Area	D. Dales	Derbyshire
Detached	345	40.5	40.3	31.8
Semi-detached	300	35.2	30.2	38.7
Terraced	179	21.0	19.6	20.6
Flat/maisonette/apartment	28	3.3	9.7	8.6
Other	0	0.0	0.2	0.3

Table KS401EW

Marital status

Marital status	Number of	% of	% of people aged 16+		
	people	This Area	D. Dales	Derbyshire	
Single	364	23.9	25.4	29.3	
Married	868	57.1	54.8	50.5	
Same-sex civil partnership	6	0.4	0.3	0.2	
Separated	46	3.0	2.1	2.4	
Divorced	125	8.2	9.0	9.9	
Widowed / surviving partner	112	7.4	8.4	7.7	

Table KS103EW

Health

Health	Number of	% of total population		
	people	This Area	D. Dales	Derbyshire
People whose day-to-day activities are limited	296	15.8	18.5	20.4
People with 'bad' general health	54	2.9	4.5	6.2
People providing unpaid care	242	12.9	12.7	12.1

Table KS301EW



Stanton

Area type and code Ward (E05003363)

Ethnicity

Ethnic group	Number of	%	of total populatio	n
	people	This Area	D. Dales	Derbyshire
White British	1,815	96.9	96.8	95.8
Black and Minority Ethnic (BME)	59	3.1	3.2	4.2
White Other	43	2.3	1.8	1.7
Mixed/multiple ethnic groups	7	0.4	0.7	0.9
Asian/Asian British	9	0.5	0.6	1.1
Black/African/Caribbean/Black British	0	0.0	0.1	0.4
Other ethnic group	0	0.0	0.0	0.1

Table KS201EW

Religion

Religion	Number of	% of to	otal population	
	people	This Area	D. Dales	Derbyshire
Christian	1,224	65.3	68.7	63.6
Buddhist	2	0.1	0.2	0.2
Hindu	0	0.0	0.1	0.2
Jewish	2	0.1	0.1	0.0
Muslim	2	0.1	0.2	0.3
Sikh	0	0.0	0.0	0.3
Other religions	2	0.1	0.3	0.4
No religion	481	25.7	23.2	28.0
Not stated	161	8.6	7.2	7.0

Table KS209EW

Migration

Country of birth by year of arrival in the UK	Number of	% of total residents			
	people	This Area	D. Dales	Derbyshire	
From within the UK total	1,806	96.4	96.7	96.7	
From outside the UK total	68	3.6	3.3	3.3	
of which					
- Ireland	10	0.5	0.3	0.3	
- Other EU country	17	0.9	0.9	0.9	
- European (Non-EU country)	12	0.6	0.1	0.1	
- Other parts of the world	29	1.5	1.6	1.6	

Table LC2804EW

Length of residence in the UK	Number of % of total resid			dents	
	people	This Area	D. Dales	Derbyshire	
Less than 2 years	12	0.6	0.3	0.3	
2 years or more but less than 5 years	11	0.6	0.4	0.5	
5 years or more but less than 10 years	18	1.0	0.5	0.6	
10 years or more	27	1.4	2.1	2.0	
Born in the UK	1,806	96.4	96.7	96.7	

Table QS803EW



Stanton

Area type and code Ward (E05003363)


Education

Full-time	Number	% of population in age group			
students	Number	This Area	D. Dales	Derbyshire	
aged 16-17	44	86.3	88.6	86.3	
aged 18-74	27	2.1	2.4	2.9	

Table KS501EW

Qualifications	People	% of all people aged 16+						
	(aged 16+)	This Area	D. Dales	Derbyshire				
No qualifications	316	20.8	21.5	25.7				
Highest level attained								
GCSE	436	28.7	26.9	30.3				
Degree or diploma	508	33.4	33.4	23.7				

Table KS501EW



Workforce

Economic activity		People aged 16-74							
	Т	his Area		Der	byshire Dal	es	[Derbyshire	
	Males I	Females	All	Males	Females	All	Males	Females	All
Economically active									
- number	536	473	1,009	19,566	16,975	36,541	211,349	185,704	397,053
- rate (%)	80.6	68.5	74.4	75.1	65.5	70.3	74.8	65.1	69.9
All unemployed									
- number	21	20	41	863	531	1,394	13,541	8,665	22,206
- rate (%)	3.2	2.9	3.0	3.3	2.0	2.7	4.8	3.0	3.9
Economically inactive									
- number	129	218	347	6,492	8,945	15,437	71,240	99,505	170,745
- rate (%)	19.4	31.5	25.6	24.9	34.5	29.7	25.2	34.9	30.1

Table KS601EW KS602EW and KS603EW

Hours worked		% of people aged 16-74 in employment					
	Full time	Full time (more than 30 hrs)			ne (30 hrs or les	ss)	
	This Area	D. Dales	Derbyshire	This Area	D. Dales	Derbyshire	
All	66.6	67.5	70.3	33.4	32.5	29.7	
Males	85.4	84.7	86.5	14.6	15.3	13.5	
Females	45.4	47.9	52.1	54.6	52.1	47.9	

Table KS604EW

People travelling to work	This Area	D. Dales	Derbyshire
- works mainly at or from home %	15.5	18.6	10.5
- by car or van %	69.0	61.2	65.6
- by public transport or taxi %	3.4	3.5	6.6
- by all other methods of travel %	12.1	16.7	17.4
Average distance travelled km	17.0	17.6	15.2

Table LC7101EW and QS702EW





Stanton

Area type and code Ward (E05003363)

Workforce (continued)

Industry	Number	mber % of people aged 16-74 in employment			
(people aged 16-74 in employment)	of workers	This Area	D. Dales	Derbyshire	Chart category
Agriculture, forestry and fishing	21	2.2	3.5	1.0	Other
Mining, quarrying and utilities	21	2.2	2.5	1.9	Other
Manufacturing	93	9.6	11.3	14.9	Manufacturing
Construction	86	8.9	8.5	8.5	Other
Wholesale and retail	140	14.5	13.8	16.6	Services
Business services	279	28.9	27.2	25.1	Services
Public services	272	28.2	27.6	27.5	Services
Other services	53	5.5	5.6	4.5	Services

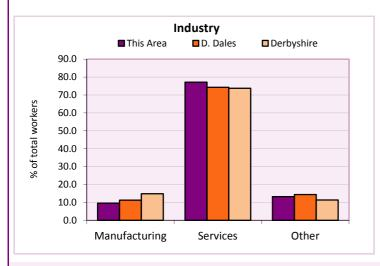
Table KS605EW

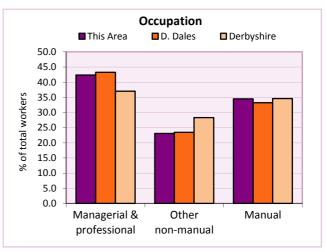
Occupation	Number	% of people ag	ed 16-71 in a	mnlovment
(people aged 16-74 in employment)	of workers	This Area	D. Dales	Derbyshire
Managers, directors & senior officials	115	11.9	14.0	10.9
Professional	192	19.9	19.2	15.1
Associate professional & technical	102	10.6	10.1	11.0
Administrative & secretarial	72	7.5	9.6	10.9
Skilled trades	164	17.0	15.1	13.3
Caring, leisure & other services	89	9.2	8.1	9.6
Sales & customer service	62	6.4	5.8	7.9
Process, plant & machine operatives	63	6.5	7.4	9.6
Elementary occupations	106	11.0	10.8	11.7

Chart category

Managerial & professional
Managerial & professional
Managerial & professional
Other non-manual
Manual
Other non-manual
Other non-manual
Manual
Manual

Table KS608EW





For an **explanation** of the various terms used in these tables, please see the accompanying **Glossary**.

Extension profiles covering the following topics in more detail will also be available: **Population**, **Economic Activity**, **Equalities**, **Health**, **Households**, **and Housing**.

Profiles in Adobe Acrobat (pdf) format can be downloaded from the Derbyshire Observatory web site, which also provides interactive maps and charts - http://observatory.derbyshire.gov.uk

Please note that figures vary across the Census Profiles as different denominators are used. 2011 Census Table reference numbers are provided beneath each individual table in the Census Profiles should you require further information.

Version: 6.31

