

Policy & Research Division, Derbyshire County Council

Draycott

Area type and code Ward (E05003372)

Population

Population change since 2001						
Change in		% change				
numbers	This Area	Erewash	Derbyshire			
+412	+10.6	+1.8	+4.8			

2011 Census Table KS101EW and 2001 Census Table S001

Residents	Number
Total resident population	4,306
- in households	4,235
- in communal establishments	71

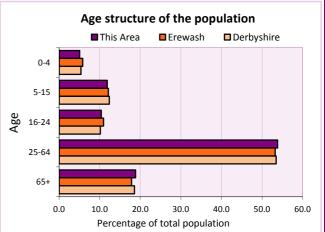
Table KS101EW

Density of populatio	n		
Area	Per	sons per hecta	re
(hectares)	This Area	Erewash	Derbyshire
1,906	2.3	10.2	3.0

Table KS101EW

Age	Number of	% of total population			
structure	people	This Area	Erewash	Derbyshire	
0-4 years	219	5.1	5.8	5.4	
5-15 years	510	11.8	12.1	12.4	
16-24 years	448	10.4	10.9	10.2	
25-64 years	2,318	53.8	53.3	53.5	
65 and over	811	18.8	17.8	18.6	

Table KS102EW



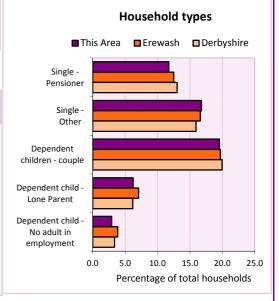
Households

Total households	Average household size (persons)			
Number	This Area	Erewash	Derbyshire	
1,884	2.29	2.30	2.31	

Table KS101EW and KS403EW

Household types		% of total households			
	Number	This Area	Erewash	Derbyshire	
Single person households	537	28.5	29.1	28.9	
Pensioner	221	11.7	12.5	13.0	
Other	316	16.8	16.6	15.9	
Households with dependent children					
All	510	27.1	28.3	27.6	
Couple	368	19.5	19.7	19.9	
Lone parent	117	6.2	7.1	6.2	
No adult in employment	55	2.9	3.9	3.4	
One person with a long-t	erm health	problem -			
or disability	76	4.0	4.5	4.5	
				1 1/0 / 0 0 = 1 /	

Table KS105EW and KS106EW



Car/van ownership	Number of	% of total households		
	households	This Area	Erewash	Derbyshire
No car or van	288	15.3	22.4	20.1

Table KS404EW



Draycott

Area type and code Ward (E05003372)

Accommodation

Tenure	Number of	% of total households		lds
	households	This Area	Erewash	Derbyshire
Owner-occupied	1,365	72.5	73.0	71.4
Rented from council/housing association	233	12.4	13.0	15.3
Private/other rented	260	13.8	12.9	12.0
Living rent free	26	1.4	1.2	1.3

Table KS402EW

Amenities	Number of	% of total households		
	households	This Area	Erewash	Derbyshire
Overcrowded households	66	3.5	3.7	3.7
Households without central heating	46	2.4	3.2	2.0

Total household spaces 1,967

Table KS403EW

Table KS401EW

Type of accommodation	Number of	% of tota	l household s	paces
	household			
	spaces	This Area	Erewash	Derbyshire
Detached	587	29.8	28.3	31.8
Semi-detached	756	38.4	44.2	38.7
Terraced	350	17.8	19.1	20.6
Flat/maisonette/apartment	268	13.6	8.3	8.6
Other	6	0.3	0.1	0.3

Table KS401EW

Marital status

Marital status	Number of	% c	% of people aged 16+		
	people	This Area	Erewash	Derbyshire	
Single	1,055	29.5	31.2	29.3	
Married	1,766	49.4	48.4	50.5	
Same-sex civil partnership	6	0.2	0.1	0.2	
Separated	104	2.9	2.5	2.4	
Divorced	370	10.3	10.2	9.9	
Widowed / surviving partner	276	7.7	7.5	7.7	

Table KS103EW

Health

Health	Number of	% of total population		
	people	This Area	Erewash	Derbyshire
People whose day-to-day activities are limited	788	18.3	19.3	20.4
People with 'bad' general health	239	5.6	5.6	6.2
People providing unpaid care	493	11.4	11.2	12.1

Table KS301EW



Draycott

Area type and code Ward (E05003372)

Ethnicity

Ethnic group	Number of	% (of total population	า
	people	This Area	Erewash	Derbyshire
White British	4,144	96.2	95.2	95.8
Black and Minority Ethnic (BME)	162	3.8	4.8	4.2
White Other	65	1.5	1.9	1.7
Mixed/multiple ethnic groups	42	1.0	1.1	0.9
Asian/Asian British	42	1.0	1.2	1.1
Black/African/Caribbean/Black British	12	0.3	0.5	0.4
Other ethnic group	1	0.0	0.1	0.1

Table KS201EW

Religion

Religion	Number of	% of t	otal population	
	people	This Area	Erewash	Derbyshire
Christian	2,559	59.4	57.8	63.6
Buddhist	3	0.1	0.2	0.2
Hindu	12	0.3	0.4	0.2
Jewish	5	0.1	0.0	0.0
Muslim	18	0.4	0.2	0.3
Sikh	3	0.1	0.3	0.3
Other religions	18	0.4	0.4	0.4
No religion	1,396	32.4	33.9	28.0
Not stated	292	6.8	6.9	7.0

Table KS209EW

Migration

Country of birth by year of arrival in the UK	Number of	% of	total residents	
	people	This Area	Erewash	Derbyshire
From within the UK total	4,166	96.7	96.4	96.7
From outside the UK total	140	3.3	3.6	3.3
of which				
- Ireland	6	0.1	0.4	0.3
- Other EU country	45	1.0	1.0	0.9
- European (Non-EU country)	9	0.2	0.1	0.1
- Other parts of the world	80	1.9	1.7	1.6

Table LC2804EW

Length of residence in the UK	Number of	% of		
	people	This Area	Erewash	Derbyshire
Less than 2 years	8	0.2	0.3	0.3
2 years or more but less than 5 years	17	0.4	0.5	0.5
5 years or more but less than 10 years	18	0.4	0.6	0.6
10 years or more	97	2.3	2.3	2.0
Born in the UK	4,166	96.7	96.4	96.7

Table QS803EW



Draycott

Area type and code Ward (E05003372)

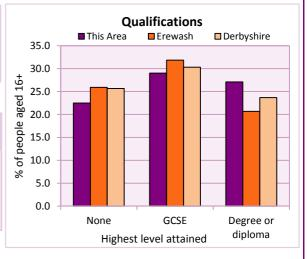
Education

Full-time	Number	% of population in age group				
students	Number	This Area	Erewash	Derbyshire		
aged 16-17	93	87.7	85.7	86.3		
aged 18-74	84	2.7	2.9	2.9		

Table KS501EW

Qualifications	People	% of all people aged 16+					
	(aged 16+)	This Area	Erewash	Derbyshire			
No qualifications	805	22.5	25.9	25.7			
Highest level attained							
GCSE	1,038	29.0	31.9	30.3			
Degree or diploma	969	27.1	20.7	23.7			

Table KS501EW



Workforce

Economic activity		People aged 16-74							
	T	This Area		Erewash			Derbyshire		
	Males	Females	All	Males	Females	All	Males	Females	All
Economically active									
- number	1,239	1,084	2,323	31,164	27,880	59,044	211,349	185,704	397,053
- rate (%)	78.9	67.4	73.1	76.4	66.7	71.5	74.8	65.1	69.9
All unemployed									
- number	77	52	129	2,293	1,449	3,742	13,541	8,665	22,206
- rate (%)	4.9	3.2	4.1	5.6	3.5	4.5	4.8	3.0	3.9
Economically inactive									
- number	331	525	856	9,633	13,932	23,565	71,240	99,505	170,745
- rate (%)	21.1	32.6	26.9	23.6	33.3	28.5	25.2	34.9	30.1

Table KS601EW KS602EW and KS603EW

Hours worked	% of people aged 16-74 in employment					
	Full time (more than 30 hrs)			Part time (30 hrs or less)		
	This Area	Erewash	Derbyshire	This Area	Erewash	Derbyshire
All	74.2	71.6	70.3	25.8	28.4	29.7
Males	87.7	87.4	86.5	12.3	12.6	13.5
Females	59.0	54.2	52.1	41.0	45.8	47.9

Table KS604EW

People travelling to work	This Area	Erewash	Derbyshire
- works mainly at or from home %	12.1	8.5	10.5
- by car or van %	68.1	63.8	65.6
- by public transport or taxi %	6.5	8.4	6.6
- by all other methods of travel %	13.3	19.2	17.4
Average distance travelled km	15.2	13.5	15.2

Table LC7101EW and QS702EW



Page



Draycott

Area type and code Ward (E05003372)

Workforce (continued)

Industry	Number	% of people ag	ed 16-74 in e	mployment	
(people aged 16-74 in employment)	of workers	This Area	Erewash	Derbyshire	Chart categor
Agriculture, forestry and fishing	15	0.7	0.3	1.0	Other
Mining, quarrying and utilities	47	2.2	1.8	1.9	Other
Manufacturing	331	15.2	16.3	14.9	Manufacturing
Construction	206	9.4	8.7	8.5	Other
Wholesale and retail	365	16.7	17.8	16.6	Services
Business services	574	26.3	25.6	25.1	Services
Public services	557	25.5	25.5	27.5	Services
Other services	87	4.0	3.9	4.5	Services

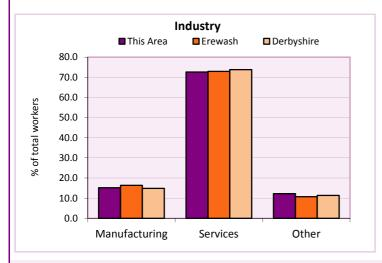
Table KS605EW

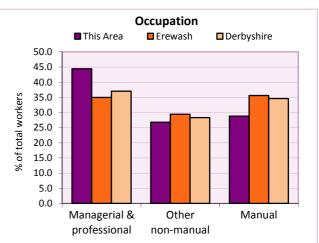
Occupation	Number	% of people ag	=	
(people aged 16-74 in employment)	of workers	This Area	Erewash	Derbyshire
Managers, directors & senior officials	310	14.2	10.0	10.9
Professional	375	17.2	13.6	15.1
Associate professional & technical	284	13.0	11.3	11.0
Administrative & secretarial	240	11.0	11.5	10.9
Skilled trades	278	12.7	13.7	13.3
Caring, leisure & other services	167	7.7	8.9	9.6
Sales & customer service	178	8.2	9.0	7.9
Process, plant & machine operatives	162	7.4	9.8	9.6
Elementary occupations	188	8.6	12.0	11.7

Chart category

Managerial & professional
Managerial & professional
Managerial & professional
Other non-manual
Manual
Other non-manual
Other non-manual
Manual
Manual

Table KS608EW





For an **explanation** of the various terms used in these tables, please see the accompanying **Glossary**.

Extension profiles covering the following topics in more detail will also be available: **Population**, **Economic Activity**, **Equalities**, **Health**, **Households**, **and Housing**.

Profiles in Adobe Acrobat (pdf) format can be downloaded from the Derbyshire Observatory web site, which also provides interactive maps and charts - http://observatory.derbyshire.gov.uk

Please note that figures vary across the Census Profiles as different denominators are used. 2011 Census Table reference numbers are provided beneath each individual table in the Census Profiles should you require further information.

Version: 6.31

